

# PARKS • RECREATION • OPEN SPACE

January 2023



### Acknowledgments

The City of McKinney provided ongoing support to the Dunaway Team throughout the Master Planning process.

#### **CITY COUNCIL**

GEORGE FULLER Mayor

RAINEY ROGERS Mayor Pro Tem

JUSTIN BELLER PATRICK CLOUTIER GERE FELTUS RICK FRANKLIN CHARLIE PHILIPS

#### **CITY STAFF**

PAUL GRIMES City Manager

KIM FLOM Assistant City Manager

**BARRY SHELTON** Assistant City Manger

**STEVE TILTON** Assistant City Manager

MICHAEL KOWSKI Parks & Recreation Director

**JENNY BAKER** Parks, Planning & Development Manager

JILL YOUNT Parks Planning Manager

#### PARKS & RECREATION ADVISORY BOARD

SAMUEL FRANKLIN WINDY GALLAGHER LUANNE MALNORY BRUCE MEAD BOYD PELLEY KELVIN THOMAS RIC ANDERSON - ALTERNATE MONICA ESCAMILLA - ALTERNATE

#### CDC

MARY BARNES-TILLEY JOY BOOTH DEBORAH BRADFORD DAVID KELLY KATHRYN MCGILL ANGELA RICHARDSON-WOODS DAVID RICHE - ALTERNATE JON DELL'ANTONIA - ALTERNATE

#### **DUNAWAY TEAM**

PHILIP NEELEY, ASLA Project Director

**ELIZABETH McILRATH, ASLA** *Project Manager* 

**KOURTNEY GOMEZ** Graphic Designer

## Contents

4

Executive Summary

10 Introduction

13 Methodology

16 Inventory

81 Population & Demographics

87 Standards

**100** Needs Assessment

104 Priority Rankings

107 Implementation

172 Appendix



## Executive Summary



McKinney is not only a destination community that has been widely recognized as one of the best places to live, but it is also greatly known for its robust park system, which exemplifies their "Unique by Nature" brand. Dunaway was commissioned to work with the Parks Department and City Leaders in updating the Parks, Recreation and Open Space Master Plan (Parks Master Plan) to continue to position the City to account for future development while integrating the parks system into the City and its economic success.

Some of the major goals of the Parks Master Plan include:


- Keep developing new and creative park resources that will serve the various growth areas across the City
- Focus on strength reinvestment in existing parks in three key categories: restore, enhance, and reimagine
- Identify and maintain the City's natural resources for environmental stewardship and recreational enjoyment
- Coordinate the Parks Master Plan with the separate Trails Master Plan to expand the City's trail network throughout McKinney
- Identify key partnerships with public/public, public/private, and public/not for profits that can support both capital investments and long-term maintenance costs
- Continue conservation efforts for all parks and park land, including additional trees and shade throughout the City

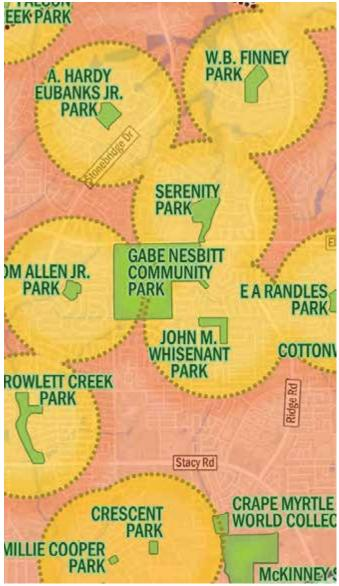
### **INVENTORY OF PARK LAND**

Existing Pa	rk Land Acreage in McKinney
267.91	Neighborhood Park
993.17	Community Park
243.5	Special Purpose Park
1,492.43	Linear Parks & Open Space



Existing Facilities	in McKinney
Baseball Fields	11
Basketball Courts (Outdoor)	19
Pavilion/Picnic Shelter	73
Pickleball Courts (Outdoor)	8
Playgrounds	67
Recreation Center	170,000
Soccer Fields (League)	21
Softball Fields	11
Swimming Pool (Outdoor)	5
Tennis Courts	24
Trails	78
Volleyball Courts (Outdoor)	3





### **NEEDS ASSESSMENT**

Priorities for the overall park system were defined by a series of key meetings, conducted by Dunaway and City staff, to get input on the desires and needs for McKinney park improvements.

First, City staff shared with the Dunaway team the previous citizen survey information related to parks and recreation. Work sessions with the Parks and Recreation staff were also facilitated in order to get their input on the park systems future needs over the next 5 to 10 years.

The Park Board and McKinney Community Development Corporation were then brought into a work session, with City staff and the Dunaway team, to discuss their input on park needs and current trends in recreation that are impacting McKinney.

The final step involved the Dunaway team taking the information from previous public input data and recent work sessions to create a specific ranking of priorities for both outdoor and indoor recreation. Separate rankings were performed by the Park Board, Community Development Corporation, and City staff. These priorities were reviewed and confirmed in a follow-up meeting with all parties. This overall process led to priorities for McKinney's parks system (indoor & outdoor facilities) over the next five to ten years.

\*See page 88 full park service area map

### **PRIORITY NEEDS**

### **Priority Rankings - Outdoor Facilities**

Rank	High Priorities	High	Rank	Мос
1	Trails	•	14	Play
2	Downtown Park	•	15	Learr
3	Multi-Use Fields	•	16	Dog
4	Lighting in Parks	•	17	Publi
5	Restroom / Concessions	•	18	Fishir
6	Outdoor Fitness	•	19	Tech
7	Shade Structures	•	20	Wate
8	Special Events	•	21	Softb
9	Pavilions	•	22	Base
10	Wayfinding / Signage	•		
11	Nature Preserve	•		
12	Practice Fields	•		
13	Soccer Fields	•		

14	Playgrounds	
15	Learning Center	<b>♦</b>
16	Dog Park	€/_+
17	Public Art	•
18	Fishing Piers	•
19	Technology in Parks	<b>ب</b>
20	Waterpark	•
21	Softball Fields	<b>ب</b>
22	Baseball Fields	•

#### **Priority Rankings - Indoor Facilities**

Rank	High Priorities	High	Rank	Moderate Priorities	Moderate
1	Expand Recreation Center	•	3	Indoor Athletic Center	•
2	Adult / Senior Center	•	4	Nature & Event Center	
			5	New Recreation Center	•



### **ACTION PLAN**

#### **HIGH PRIORITY ITEMS**


\*See pages 155 - 158 for complete high & moderate priority charts.

	A. Hardy Eubanks, Jr.	Al Ruschhaupt Soccer Complex	Alex Clark Memorial Disc Golf	Ash Woods	Aviator	Bonnie Wenk	Carey Cox Memorial	Central Park	Cottonwood	<b>Crape Myrtle World Collection</b>	Day Labor Plaza	Dowell Property	Dwayne Howell Meditation Garden	Dr. Charles McKissick	Dr. Glenn Mitchell Memorial	Dr. Mack Hill	E. A. Randles	Erwin Park	Ezra Lee (Tinker) Memorial	Falcon Creek	Finch Park	Fitzhugh	Gabe Nesbitt Community Park	George Webb	Gray Branch	
--	-----------------------	------------------------------	-------------------------------	-----------	---------	-------------	--------------------	--------------	------------	--------------------------------------	-----------------	-----------------	---------------------------------	-----------------------	-----------------------------	---------------	---------------	------------	----------------------------	--------------	------------	----------	-----------------------------	-------------	-------------	--

Outdo	oor																								
1	Trails		٠	• • • • • •	• • • • • • • • • •	2 · · · · · · · · · · · · · · · · · · ·	٠	• • • • •	• • • • • • • •			 ٠		_				٠	• • • • • • • • •	٠	**************************************	*	٠		•
2	Downtown Park						*		٠						٠				0 0 0 0 0 0 0 0 0 0 0 0 0 0						
3	Multi-Use Fields			• • • • •			• • • • •					•							0 0 0 0 0 0 0 0 0 0 0 0 0 0 0 0 0 0 0				٠		•
4	Lighting in Parks		٠	*	٠	٠	٠	٠	٠		٠	 		٠	٠		٠	٠	٠	٠	٠	٠	٠	٠	•
5	Restroom / Concession		٠		•	•	• • • •										٠	٠	0 0 0 0 0 0 0	•	• • • • •	*	٠		•
6	Outdoor Fitness	٠		*	٠	٠	*	٠		_				٠		٠	٠		0 0 0 0 0 0 0	٠	٠		٠		
7	Shade Structures		٠	٠	٠	٠	٠	٠						٠			٠			٠			٠		٠
8	Special Events						٠		٠		٠				٠			٠	0 0 0 0 0 0 0 0 0 0 0 0 0 0		٠		٠		
9	Pavilions			• • • • •	٠		• • • • •		U			• • • •					٠	٠	0 0 0 0 0 0 0 0 0 0 0 0 0 0 0 0 0 0 0	• • • • •			٠		•
10	Wayfinding / Signage		٠	U	٠		٠	٠	٠		U		٠	٠	٠	٠	٠	٠	٠	٠	٠	٠	٠		•
11	Nature Preserve			• • • • •	• • • • • • • • • •	0 0 0 0 0 0 0 0 0 0 0 0 0 0 0 0 0 0 0	• • • • • • •	*										٠			0 0 0 0 0 0 0 0 0 0 0 0 0 0 0 0 0 0 0				· · · · · · · · · · · · · · · · · · ·
12	Practice Fields				٠	٠	•	٠											0 0 0 0 0 0 0	•	• • • •		٠		
13	Soccer Fields		U																						٠
ndoo	r																								
1	<b>Expand Recreation Center</b>				*		* * * * *														* * * * * * * * * * * * * * * * * * *		٠		· · · · · · · · · · · · · · · · · · ·
2	Adult / Senior Center			*	*	*	*	*											•	• • • •	* * * *	*		• • • •	* * * *



## Introduction



McKinney is widely recognized as an exceptional community in the DFW region, having been ranked as a "best place to live" both locally and nationally. The qualities that make McKinney attractive are what continue to draw new residents, visitors and businesses there today. These qualities include beautiful tree-lined roadways, distinct residential neighborhoods, outstanding educational opportunities, diverse business establishments, a vibrant historic downtown, and an exceptional parks systems – one of the key components of McKinney's "Unique by Nature" brand.

Unique by Nature speaks to McKinney's inherent uniqueness and sense of place. It also speaks to the City's vast and beautiful parks system – offering lakes, streams, greenbelts, forests, sports, nature, conservation, and inspiration. As McKinney grows and diversifies, the parks system will continue to be a treasure for its citizens and visitors. In short, its magnificent resources will highlight McKinney's quality of life for decades to come.

### **DESTINATION COMMUNITY**

Within an hour of both downtown Dallas and Fort Worth, McKinney is a picturesque city with a small-town atmosphere. For many years McKinney has thrived off the regional activities associated with being part of the DFW Metroplex. Its southern charm, green spaces and comfortable pace belie the fact that McKinney is one of the choice cities in America.

While many factors combine to make McKinney a truly special place, it's the people of McKinney who bring these qualities to life. A community spirit is evident in a friendly, safe and inviting city that holds strong ties to its roots and cultural heritage. Additionally, the City enjoys robust economic development and diverse recreational amenities that compliment and expand its touted destination.

### **UPDATED PARKS MASTER PLAN**

To keep McKinney's parks system as one of the city's cornerstones, Dunaway Associates was commissioned to work with the Parks Department and City Leaders in updating its 2017 Parks, Recreation and Open Space Master Plan (Parks Master Plan). This Parks Master Plan positions the City to be in front of future development, and to help interweave its great parks system into the fabric of the City and strategy for economic success. Through balanced parks and open space development, a visionary network of parks, facilities, and natural resources, McKinney will continue to be set apart as a premier community in the North Texas region.

Some of the major goals of the Parks Master Plan include:

- Keep developing new and creative park resources that will serve the various growth areas across the City
- Focus on strength reinvestment in existing parks in three key categories: restore, enhance, and reimagine
- Identify and maintain the City's natural resources for environmental stewardship and recreational enjoyment
- Coordinate the Parks Master Plan with the separate Trails Master Plan to expand the City's trail network throughout McKinney
- Identify key partnerships with public/public, public/private, and public/ not for profits that can support both capital investments and long-term maintenance costs







## Methodology

The Dunaway planning team worked closely with City staff and various groups during the entire master planning process. This included a Staff Advisory Group, the Park Board, and the Community Development Corporation. Each group was engaged by the team to provide input on the future direction and priorities for the entire parks system.

This update was prepared using a two-phase planning process. Phase I focused on the Inventory and Needs for the parks system. Phase II involved recommendations, implementations & preparation of the Master Plan documents. A detailed outline of the planning process is as follows:

### **PHASE I - INVENTORY & NEEDS**



#### Data Collection & Base Mapping

A digital base map was prepared illustrating information such as existing park sites, schools, City facilities, drainage corridors, and streets using McKinney's GIS database.



#### Inventory & Supply Analysis

A digital base map was prepared illustrating information such as existing park sites, schools, City facilities, drainage corridors, and streets using McKinney's GIS database.



#### Population & Demographics

The City provided the team with the latest updates of demographic and population information for McKinney. This information included factors of population, race, housing, employment, income, and future growth.



#### **Standards Analysis**

The team utilized some of the published recommendations by the National Recreation and Park Association (NRPA), as well as local DFW criteria, for evaluating standards for both park acreages and facilities.



#### **Demand Analysis & Needs Assessment**

A series of work sessions were utilized to determine the park and recreation needs of the community. From the feedback from City staff, CDC, Park Board, the team was able to quantify the specific needs for the parks system.

### **PHASE II - MASTER PLAN**

#### Priority Rankings

The team developed a priority criteria system for ranking high, moderate, and low priority needs. From this, a weighted priority ranking was established based upon input from the various sources.



#### Preliminary Master Plan

The team prepared the Preliminary Park Master Plan document outlining the entire process, findings, and recommendations. This included preparing exhibits/maps for the items recommended with the Action Plan.



#### Action Plan

The team prepared specific recommendations in an Action Plan that outlines renovations and new development of parks and recreational facilities to meet current and future needs within the community.



#### Implementation Plan

An Implementation Plan was developed for projected costs within the Action Plan. This included funding recommendations that could be utilized over the next 10 years.



#### Final Master Plan

The team prepared the Final Master Plan document. This task included final presentations to the City Council.



## Parks Inventory



Over the years, the Parks Department staff have done an excellent job of keeping an up-to-date inventory of recreational amenities at each park site. This requires an ongoing effort, especially with the notable size and diversity of McKinney's park system. Staff provided the Dunaway team with a full inventory of parks and indoor facilities, along with excellent photography of each park.

Utilizing this existing information, the Dunaway team was able to compile a complete inventory of all existing parks, recreation facilities and open spaces in the system. From this inventory, City staff and the Dunaway team toured all the park sites throughout McKinney. The following pages provide a summary inventory of the existing parks and recreational facilities throughout the City.













### A. Hardy Eubanks, Jr. Park

Classification: Neighborhood Park 1501 Round Hill Road Acres: 10.44



### Park Amenities:

Basketball Courts - 1 Backstops - 1 Practice Fields - 1 Playgrounds - 1 Jogging Trail - 0.4 mi Small Pavilions - 1 Picnic Units - 12

### Ash Woods Park











### Park Amenities:

Basketball Courts - 1 Practice Fields - 2 Playgrounds - 1 Jogging Trail - 0.4 mi Splash Pad - 1 Small Pavilions - 1 Picnic Units - 9 BBQ Grills - 5 Drinking Fountain - 1



### **Aviator Park**

Classification: Neighborhood Park 1201 Monticello Dr Acres: 10







### Park Amenities:

- Basketball Courts 1 Multi-Purpose Fields - 1 Playgrounds - 1 Jogging Trail - 0.3 mi Splash Pad - 1 Small Pavilions - 1 Picnic Units - 4
- BBQ Grills 2 Drinking Fountain - 1 Off Street Parking - 15



### **Carey Cox Memorial Park**

Classification: Neighborhood Park 1611 N Stonebridge Dr Acres: 10







### Park Amenities:

Parks Administration Offices Multi-Purpose Fields - 1 Climbing Boulders - 1 Playgrounds - 1 Jogging Trail - 0.3 mi Small Pavilions - 1 Off Street Parking - 19

### **Cottonwood Park**

Classification: Neighborhood Park 212 McMakin St Acres: 3.2









### Park Amenities:

Basketball Courts - 1 Playgrounds - 2 Pavilions - 2 Multi-Purpose Field - 1 Splashpad - 1 Off Street Parking - 26

### **Crescent Park**

Classification: Neighborhood Park 6240 Rundell Way Acres: 2.2





D

CRESCENT

PARK

- Statut Barnet



### Park Amenities:

Walking Path Open Space Pedestrian Seating Plazas



### Dr. Charles McKissick Park

Classification: Neighborhood Park 2702 Taylor-Burk Dr Acres: 7







### Park Amenities:

Backstops -1 Multi-Purpose Fields - 1 Playgrounds - 1 Jogging Trail - 0.4 mi Small Pavilions - 1 Picnic Units - 2 BBQ Grills - 1 Drinking Fountains - 1



### Dr. Mack Hill Park

Classification: Neighborhood Park 1849 Reagan Dr Acres: 16.9







### Park Amenities:

Multi-Purpose Fields - 1 Off Street Parking - 23 Playgrounds - 1 Jogging Trail - 1.2 mi Splash Pads - 1 Large Pavilions - 1 Picnic Units - 5 Memorial Monument



### E.A. Randles Park

Classification: Neighborhood Park 5400 Cedar Elm Dr Acres: 30







### Park Amenities:

Baseball Fields - 1 Basketball Courts - 1 Multi-Purpose Fields - 2 Playgrounds - 1 Small Pavilions - 1 Picnic Units - 4 Off Street Parking - 19

### Falcon Creek Park

Classification: Neighborhood Park 301 Peregrine Dr Acres: 11.6









### Park Amenities:

- Basketball Courts 1 Backstops - 1 Playground Units - 2 Jogging Trail - 0.3 mi Stocked Fishing Pond - 1 Small Pavilions - 1 Picnic Units - 6
- BBQ Grills 3 Drinking Fountain - 1 Lakes or Ponds - 1 Off Street Parking - 16

### Fitzhugh Park

Classification: Neighborhood Park 700 Fitzhugh St Acres: 1.2



### Park Amenities:

Basketball Courts - 1 Multi-Purpose Fields - 1 Playgrounds - 1 Jogging Trail - 0.2 mi Small Pavilions - 1 Picnic Units - 1 BBQ Grills - 1

Off Street Parking - 9











### **George Webb Park**

Classification: Neighborhood Park 10450 Mill Bend Dr Acres: 11.38



### Park Amenities:

- Basketball Courts 1 Multi-Purpose Fields - 1 Climbing Boulders - 2 Playgrounds - 1 Jogging Trail - 0.4 mi Small Pavilions - 1 Picnic Units - 7
- BBQ Grills 2 Drinking Fountains - 1 Memorial Monument - 1

### Hill Top Park

Classification: Neighborhood Park 1850 Winding Brook Dr Acres: 10.2



### Park Amenities:

Multi-Purpose Fields - 1 Playgrounds - 1 Small Pavilions - 1 Picnic Units - 2





### Horizon Park

Classification: Neighborhood Park 401 Flatrock Dr Acres: 6









### Park Amenities:

Multi-Purpose Fields - 1 Amphitheater - 1 Playgrounds - 1 Splash Pad - 1 Small Pavilions - 1 Picnic Units - 12 BBQ Grills - 2 Off Street Parking - 19

### **Inspiration Park**

Classification: Neighborhood Park 4212 Shawnee Dr Acres: 10









### Park Amenities:

Multi-Purpose Fields - 2 Playgrounds - 1 Jogging Trail - 0.5 mi Splash Pad - 1 Small Pavilions - 1 BBQ Grills - 1 Off Street Parking - 15







### Jim Ledbetter Park

Classification: Neighborhood Park 3212 Bluewood Dr Acres: 10



### Park Amenities:

Basketball Court - 1 Multi-Purpose Fields - 1 Climbing Boulders - 1 Playgrounds - 1 Jogging Trail - 0.4 mi Small Pavilions - 1 Picnic Units - 7 BBQ Grills - 5





### John M. Whisenant Park

Classification: Neighborhood Park 3701 Hudson Crossing Acres: 9.9



### Park Amenities:

Multi-Purpose Fields - 2 Playgrounds - 2 Jogging Trail - 0.4 mi Splash Pad - 1 Small Pavilions - 1 Picnic Units - 3 BBQ Grills - 1



### Mary Will Craig Park

Classification: Neighborhood Park 2701 Bois D'Arc Rd Acres: 10







### Park Amenities:

Basketball Courts - 1 Backstops - 1 Multi-Purpose Fields - 2 Playgrounds - 1 Small Pavilions - 1 Picnic Units - 1 Off Street Parking - 16



### Millie Cooper Park

Classification: Neighborhood Park 6100 Millie Way Acres: 2.055







#### Park Amenities:

Walking Paths Pedestrian Plazas

# **Murphy Park**

Classification: Neighborhood Park 1601 W Josephine St Acres: 1



### Park Amenities:

Playgrounds - 1 Small Pavilions - 1 Picnic Units - 2








# Prestwyk Park

Classification: Neighborhood Park 1617 Prestwick Hollow Dr Acres: 10





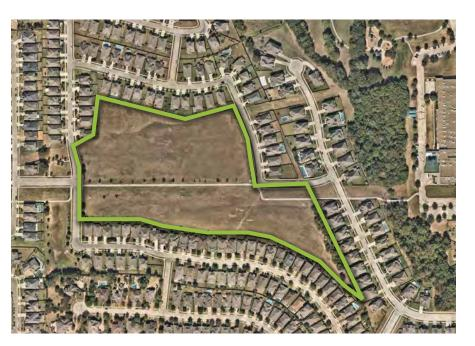
Splashpad - 1 Playground - 2 Fitness Stations Pavilion - 1 Basketball Court - 1 Learning Stations Trail Loop - 1.22 mi





# Robinson Ridge

Classification: Neighborhood Park 3900 Muscadine Dr Acres: 15








### Park Amenities:

Open Space



Classification: Neighborhood Park 4200 Big Fork Trail Acres: 20.7





### Park Amenities:

Multi-Purpose Fields - 1 Playgrounds - 1 Small Pavilions - 1 Picnic Units - 6 BBQ Grills - 2

# **Serenity Park**

Classification: Neighborhood Park 6701 Bershire Rd Acres: 16.8







### Park Amenities:

Backstops - 2BBQ Grills - 4Multi-Purpose Fields - 2Drinking Fountains - 1Playgrounds - 1Lakes or Ponds - 1Stocked Fishing Pond - 1Off Street Parking - 21Fishing Pier - 1Small Pavilions - 1Picnic Units - 6Image: Construction of the street park of the st





# Tom Allen, Jr. Park

Classification: Neighborhood Park 3301 Bahnman Acres: 6



#### Park Amenities:

Multi-Purpose Fields - 2 Playgrounds - 1 Jogging Trail - 0.4 mi Small Pavilions - 1 Picnic Units - 6 BBQ Grills - 1 Off Street Parking - 44





# Valley Creek Park

Classification: Neighborhood Park 2750 Valley Creek Trail Acres: 5



### Park Amenities:

Backstops - 2 Multi-Purpose Fields - 1 Playgrounds - 1 Small Pavilions - 1 Picnic Units - 3 Drinking Fountains - 1



# W.B. Finney Park

Classification: Neighborhood Park 6350 Glen Oaks Dr Acres: 13.3







#### Park Amenities:

Basketball Court - 1 Backstops - 2 Multi-Purpose Fields - 2 Playgrounds - 1 Small Pavilions - 1 Picnic Units - 4 BBQ Grills - 3 Drinking Fountains - 1

# Wattley Park

Classification: Neighborhood Park 912 Charleston St Acres: 9







### Park Amenities:

Basketball Court - 1 Backstops - 1 Multi-Purpose Fields - 1 Playgrounds - 1 Small Pavilions - 1 Picnic Units - 3 BBQ Grills - 1 Off Street Parking - 15







# Winniford Park

Classification: Neighborhood Park 4900 Highlands Dr Acres: 6.98



### Park Amenities:

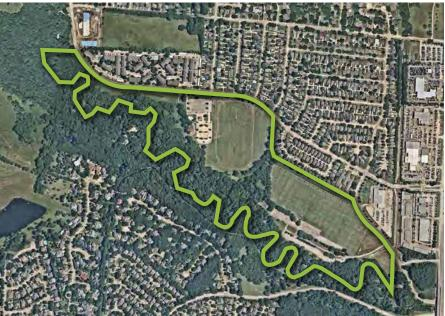
Basketball Court - 1 Multi-Purpose Fields - 1 Playgrounds - 1 Small Pavilions - 1 Picnic Units - 3 Drinking Fountains - 1 Off Street Parking - 17





### Al Ruschhaupt Soccer Complex

Classification: Community Park 1986 Park View Ave Acres: 96



### Park Amenities:

- Soccer Fields 5 Playgrounds - 1 Cricket - 2 Splash Pad - 1 Large Pavilions - 1 BBQ Grills - 16 Drinking Fountains - 2
- Amphitheater 1 Concession Building - 2 Restroom - 2 Off Street Parking - 684





### Alex Clark Memorial Disc Golf Course

Classification: Community Park 1986 Park View Ave Acres: 18



#### Park Amenities:

Disc Golf Course - 1 Sculpture - 1 Memorial Monument - 1







# **Bonnie Wenk Park**

Classification: Community Park 2996 Virginia Pkwy Acres: 216



### Park Amenities:

Multi-Purpose Fields - 2 Playgrounds - 5 Jogging Trail - 3 mi Stocked Fishing Pond - 1 Restroom - 2 Off Street Parking - 251 Handicap Parking - 6 Amphitheater/Stage - 1 Dog Park Amenities: Jogging Trail - 0.44 mi Splashpad - 1 Picnic Units - 9 Drinking Fountain - 2 Off Street Parking - 48 Handicap parking - 2







## **Erwin Park**

Classification: Community Park 4300 CR 1006 Acres: 212



### Park Amenities:

- Mountain Bike Trail 10 mi Playgrounds - 1 Camping Sites - 10 Pond - 1 Large Pavilions - 3 Picnic Pavilion - 7 Picnic Units - 33
- BBQ Grills 11 Drinking Fountain - 2 Memorial Monument - 1 Bike Repair Station - 2 Pump Track - 1 Restroom - 2 Off Street Parking - 50







# **Finch Park**

Classification: Community Park 301 W Standifer St Acres: 32.4



### Park Amenities:

- Basketball Courts 2 Tennis Courts - 1 Volleyball Courts (Sand) - 1 Playgrounds - 1 Splash Pad - 1 Jogging Trail - 0.81 mi Pickleball Courts - 8
- Large Pavilions 1 Small Pavilions - 4 Picnic Units - 32 BBQ Units - 10 Drinking Fountains - 2 Restroom - 1 Off Street Parking - 88







### Gabe Nesbitt Community Park

Classification: Community Park 7001 W Eldorado Pkwy Acres: 160



### Park Amenities:

Baseball Fields - 5 Softball Fields - 5 Tennis Courts - 23 Playgrounds - 4 Skatepark - 1 Trail - 2.45 mi Large Pavilions - 2 Small Pavilions - 4 Picnic Units - 9 Drinking Fountains - 8 Memorial Monument - 1 Concession Building - 2 Restrooms - 4 Off Street Parking - 950 Apex Amenities: Jogging Trail - 0.44 mi Basketball Indoor Court - 1 Fitness Center - 1 Indoor Tennis Courts - 6 Library - 1 PSA - 1 Fitness / Lap Pool - 1 Leisure Pool - 1 Concession Buildings - 1 Restrooms - 1







# **Grady Littlejohn**

Classification: Community Park 1405 Wilson Creek Pkwy



### Park Amenities:

Softball Fields - 6 Playgrounds - 1 Small Pavilions - 14







#### McKinney Soccer Complex at Craig Ranch

Classification: Community Park 6375 Collin McKinney Pkwy Acres: 65



#### Park Amenities:

Soccer Fields - 13 Large Pavilions - 1 Small Pavilions - 4 Picnic Units - 10 Drinking Fountains - 2 Lakes or Ponds - 1 Concession Buildings - 1 Restrooms - 1 Off Street Parking - 936

## North Park

Classification: Community Park 1701 N McDonald St Acres: 15



### Park Amenities:

Baseball Fields - 2 Restrooms - 1 Off Street Parking - 63 Juanita Maxfield Aquatic Center





# **Old Settler's Park**

Classification: Community Park 1201 East Louisiana St Acres: 29



### Park Amenities:

Playgrounds - 1 Large Pavilions - 3 Futsol/Basketball - 2 Picnic Units - 11 BBQ Grills - 4 Drinking Fountains - 1 Restroom - 2 Off Street Parking - 200 Old Settler's Recreation Center Old Settler's Aquatics Center Mouzon Ball Fields











### **Mouzon Ball Fields**

Classification: Community Park 1307 E. Greenville



### Park Amenities:

Baseball Fields (Lighted) - 3 Concession / Restroom Parking

## Towne Lake Park

Classification: Community Park 1405 Wilson Creek Pkwy Acres: 229.77





Volleyball Courts (Sand) - 2 Playgrounds - 1 Horseshoe Pits - 9 Disc Golf Course - 1 Jogging Trail - 1.2 mi Stocked Fishing Pond - 1 Fishing Pier - 1 Sculpture - 1 Large Pavilions - 3 Picnic Units - 30 BBQ Grills - 12 Drinking Fountain - 3 Concession Building - 2 Restrooms - 2 Off Street Parking - 328







### **Central Park**

Classification: Special Use Park 105 W Hunt St Acres: 0.5



MCKINNEY

**Central Park** 





### Park Amenities:

Small Pavilion - 1 Picnic Units - 1 Open Lawn








### Crape Myrtle World Collection

Classification: Special Use Park 6452 Collin McKinney Pkwy Acres: 7.2



#### Park Amenities:

Picnic Units - 2 Off Street Parking - 15



### **Creekside Park**

Classification: Special Use Park 6135 Alma Rd Acres: 2.3



#### Park Amenities:

Gateway Monument - 1 Pond - 1 Linear Trail - 0.29 mi Picnic Shelters - 3



### Day Labor Plaza

Classification: Special Use Park 120 Wilcox St Acres: 0.5







#### Park Amenities:

Shade Shelters w/ Seating - 5 Off-Street Parking








### Dr. Glenn Mitchell Memorial Park

Classification: Special Use Park 300 W Louisiana St Acres: 1



#### Park Amenities:

Sculpture - 1 Memorial Monument - 1 Fountain - 1



### **Dwayne Howell Meditation Garden**

Classification: Special Use Park 2001 S Central Expwy Acres: 1




#### Park Amenities:

Meditation Garden Nature Trail



### Ezra Lee (Tinker Taylor) Memorial Park

Classification: Special Use Park 4301 W Eldorado Pkwy Acres: 1.5







#### Park Amenities:

Picnic Units - 2 BBQ Grills - 1



### K-9 Corral Dog Park

Classification: Special Use Park 7450 Van Tuyl Pkwy Acres: 1







#### Park Amenities:

Benches Picnic Tables - 10 Fenced in Dog Park Lighting



### Oak Hollow Golf Course

Classification: Special Use Park 3005 N McDonald St Acres: 147







### Park Amenities:

Driving Range - 1 Golf Holes - 18 Small Pavilions - 1 Concession Building - 1 Restrooms - 3 Off Street Parking - 132







# Veterans Memorial Park

Classification: Special Use Park 6053 Weiskopf Ave Acres: 1.5



### Park Amenities:

Memorial Monument - 2 Fountain - 1 Walking Path Benches

### **APEX Centre**

# Classification: Recreation Facility 3003 Alma Rd









#### Amenities:

Party Rooms Indoor Gym Indoor Track Indoor/Outdoor Pool Ninja Warrior Course Fitness Area Playroom



### **Old Settler's Aquatic Center**

Classification: Recreation Facility 1101 E. Louisiana St.








#### Amenities:

Outdoor Pool Outdoor Pavilion Restrooms/Showers





### Old Settler's Recreation Center

Classification: Recreation Facility 1201 E. Louisiana St.



#### Amenities:

Multi-purpose Gyms - 2 Warming Kitchen Restrooms/Showers Activity Room Covered Outdoor Patio Multipurpose Rooms - 4







### **Recreation Center at Towne Lake**

Classification: Recreation Facility 2001 S Central Expy Acres: 60



#### Amenities:

Basketball Indoor Court - 1 Racquetball Court - 2 Fitness Center - 1 Nature Trail - 0.6 mi Playgrounds - 1 Picnic Units - 2 Meditation Garden - 1

Drinking Fountains - 2 Off Street Parking - 83





# **Senior Recreation Center**

Classification: Recreation Facility 1400 College St Acres: 28



# Amenities:

Fitness Center - 1 Nature Trail - 0.1 mi Horseshoe Pits - 2 Fitness / Lap Pool - 1 Drinking Fountains - 2 Off Street Parking - 120 Billiards Room - 1 Multi-Purpose Room - 2







# Juanita Maxfield Aquatic Center

Classification: Recreation Facility 1701 N McDonald St Acres: 6



## Park Amenities:

Leisure Pool - 1 Picnic Units - 3 Drinking Fountains - 1 Concession Building - 1 Restrooms - 1

# **Gray Branch**

Classification: Community 1289 Gray Branch Rd Acres: 219.25









### Park Amenities:

Nature Trail - 3.4 mi

Neighborhood Parks	5		-					_		_	-			1 1	-	_			Ar	men	ities		1	Aq	uati	ics	Pa	ssiv	e /	Supp	oort	Faci	lities		-		nfras	tructu	re		
	Acres	Baseball Fields	Softhall Fields	Basketball Indoor Court Basketball Court	Soccer Fields	Backstops	Multi-Purpose Fields	Racquetball Courts	Tennis Courts	Pickleball Courts	Climbing Boulders/Rock Feat.	Mountain Bike Trail (miles)	Hike and Bike Trail (miles)	Nature Trail (miles)	Playground units	Horseshoe Pits	Driving Range	Disc Golf Course	Jogging Trail	Cricket	Camping Sites	Stocked Fishing Pond	Fishing Pier	Splash Pad	Fitness/Lap Poo	Leisure Pool	Sculpture	Large Pavilions	Small Pavilions	Picnic Units	BBQ Grills	Drinking Fountains	Memorial Monument	Lakes or Ponds	Concession Bldg.	Restroom Bldgs	Off Street Parking	Handicapped Parking			
A. Hardy Eubanks, Jr	10.44			1		1	1					-	-		2				0.4									•	1	12	1				1		S				
Ash Woods	10.7			1			2								3				0.4					1					1	9	5	1					S				
Aviator	10			1			1								1		Т		0.:	_				1					1	4	2	1		г	г		15	1			
Carey Cox Memorial	10						1				1				3				0.3										1								19	1			
Cottonwood	3.2			1		1									2								1						1	2		1		Г	T		25	2			
Crescent Park	2.2																																								
Dr. Charles McKissick	7					1	1								2				0.4	4									1	2	1	1		L	T		s				
Dr. Mack Hill	16.9						1								3				1.:	_				1				1		5			1				23	2			
E. A. Randles	11.35	1		1			2								2														1	4							19	2			
Falcon Creek	11.6			1		1									2				0.3	3		1							1	6	5	1		1			16	2			
Fitzhugh	1.2			1			1								2				0.:	_		1	1						1	1	1	1					9	1			
George Webb	11.38			1			1				2				1				0.4										1	7	2	1	1				S				
Hill Top	10.2						1								1								1						1	2				1	T		s				
Horizon	6						1								1									1					1	12	2						19	1			
Inspiration	10			1			2								2				0.	5		1	1	1					1		1			1	T		15	1			
Jim Ledbetter	10			1			1				1				2				0.4										1	7	6						S				
John M. Whisenant	9.9						2								2				0.4	_				1					1	3	1						s				
Mary Will Craig	10			1		1	2								2														1	1							16	2			
Millie Cooper Park	2.055																																								
Murphy	1														2														1	2							0				
Prestwyck	10			1											4				0.0	6				1					1	4	1	1					12	1			
Robinson Ridge	15																																						i i		
_	20.7						1								2								1						1	6	2			L			s				
															a tie	9Q.)																		1	<b>4</b> . ⊦	arc	уĘч	bank	s, r. Park		
	EA		Λ	D																														L		INEIG	nbor 44	nood I 3 ج	s, jr. Patk occer Compl		
<b>RVICE AR</b>	CA	IVI.	A	r																														1		lor	nnai	ty Parl	ccer Compl	ex	
													-															150	0.89									1emo	rial Disc Go	lf	
																																		ľ		Com	múhāt	y Paik		••	
				ET.									T	7																					Ash	Wo	od3	1			
													J	4																		3	2	2			1 1 1	100gb	Park		
													1			10	CI.															_	1 -		<u> </u>					NI I	
	1.1												199																										S MASTER PLA ark	VIN	
	100	11			12				10	The second	1								10																Bon	nie	<u>Wen</u>	k			

Community Parks																				Am	eniti	es		A	quat	ics	Pa	ssive	e / S	uppo	rt Fa	cilitie	S		Infr	astruc	ct
	Acres	Baseball Fields	Softball Fields	Basketball Court	Basketball Indoor Court	Soccer Fields	Backstons	Racquetball Courts Mulit-numose fields	Tennis Courts	Volleyball Courts (Sand)	Pickleball Courts	Climbing Boulders/Rock Feat.	Mountain Bike Trail (miles)	Hike and Bike Trail (miles)	Nature Trail (miles)	Playground units	Driving Range Horseshoe Pits	Golf Holes	Disc Golf Course	Jogging Trail	Cricket	Camping Sites	Stocked Fishing Pond	Splash Pad	Fitness/Lap Pool	Leisure Pool	Sculpture	Large Pavilions	Small Pavilions	Picnic Units	BBQ Grills	Drinking Fountains	Memorial Monument	Concession Bldg.	Restroom Bldgs	Off Street Parking	
Al Ruschhaupt Soccer Complex	96		$\square$			8										1	Î	1			2			1	Î			1			16	2		1	1	684	1
Alex Clark Memorial Disc Golf	18																		1								1					;	1			S	
Bonnie Wenk	216						2	2								5				3			1										1	1	1	251	l
Bonnie Wenk Dog Park																				0.4				1						9		2				48	
Erwin Park	212												9		1	1						10	1					3	7	57	11	2 1	1	1	2	50	
Finch Park	32.4			2					1	1	8			1		2								1				1	1	32	6	2			1	88	
Gabe Nesbitt Community Park	160																											1					Т				
Skatepark																													4							114	l
Softball Complex			5													1																2		1		256	
Baseball Complex		5														1												1		9		2		1	1	155	
The Courts at Gabe Nesbitt									23							2						_						_				4 1	1		2	98	i
Old Settler's Park	29			2												1												1		8	2	1				50	
Mouzon Baseball Fields		3																														1		1	1	150	
Towne Lake	229.77									2						1	9			1.2			1	1			1	2		30	14	2		1	1	72	
Wilson Creek Softball			6													1												2	14			1		1	1	256	
Towne Lake Disc Golf										Ĺ									1																		
Subtotal	993.17	8	11	4		8	2	2	24	3	8		9	1	1 1	6	Э		2	4.6	2	10	3 1	1 3	1		2	12	26	145	49	21 3	3 3	3 6	12	2272	:

#### **p** ihborhood Park

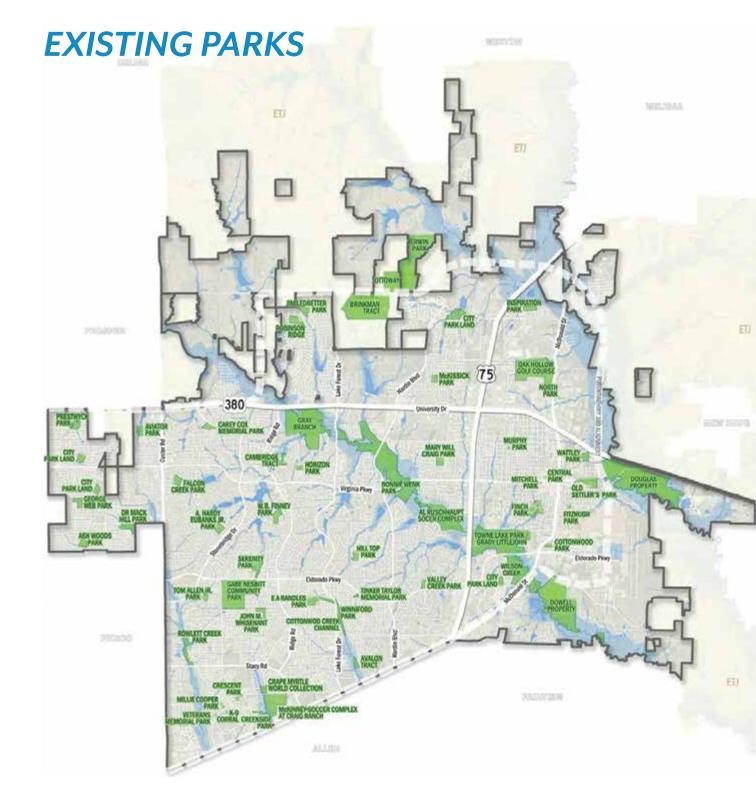
n Ihborhood Park

tion hborhood Park

**lbetter** hborhood Park

Special Purpose Parks																				Ame	enitie	s			Aqua	tics	Pa	assiv	/e / 3	Supp	ort F	acil	ities			Inf	rastru	cture
	Acres	Baseball Fields	Softball Fields	Basketball Court	Basketball Indoor Court	Soccer Fields	Mulit-purpose fields	Racquetball Courts	Tennis Courts	Volleyball Courts (Sand)	Climbing Boulders/Rock Feat.	Mountain Bike Trail (miles)	Hike and Bike Trail (miles)	Nature Trail (miles)	Playground units	Horseshoe Pits	Driving Range	Golf Holes	Disc	Jogg		Camping Sites	Stocked Fishing Pond		Fitne		Sculpture	Large Pavilions	Small Pavilions	Picnic Units	BBQ Grills	Drinking Fountains	Memorial Monument	Lakes or Ponds	Concession Bldg.	Restroom Bldgs	Off Street Parking	Handicapped Parking
Central Park	0.5	S	s		·		<u>s</u>	<u>ہ</u>	s	9		s)	5)	s	S	S	e	S	••	-	<u>ہ ہ</u>	°					e	S	<b>s</b> 1	s 1	s	<b>s</b> 1	It	s	<u>.</u>	s	۳۹ S	-
Crape Mrytle World Collection	7.2																					1								2		2					15	1
Creekside Park	2.3																			.3		T									1		1	1				
Day Labor Plaza	0.5																					1																
Dr. Glenn Mitchell Memorial Park	1																					Т					1						1				S	
Dwayne Howell Meditation Garden	1																																					
Ezra Lee (Tinker) Memorial Park	1.5																					I							1	2								
K-9 Corral Dog Park	1																													10								
McKinney Soccer Complex	65				1	3																I							4			2						
North Park	15	2																																				
Oak Hollow Golf Course	147																1	18				T							1		1				1	3	132	
Veterans Memorial Park	1.5																					1											1					
Subtotal	243.5	2			1	.3											1	18		.3							1	2	7	15	1	2	3	1	1	3	147	1
Linear Parks / Open Space																				Ame	enitie	s			Aqua	tics	Pa	assiv	/e / 3	Supp	ort F	acil	ities			Inf	rastru	cture
Wilson Creek Greenway	562.9			Т	Т	Т	Τ	Г									Т	Т	Т	Т		T	Т	Т	Ť	Π					Γ							
Trinity River Greenway	355.77																					1																
Avalon Park	6																					I																
Cottonwood Creek Greenway	20.8																					I																
Reed Parkland	21.414																					I																
Cambridge Open Space	6.3																																					
Gray Branch	219.25																					I																
Ottaway	70																																					
Brinkman	230																																					
Subtotal	1,492.434				Τ												T	T		T	Γ	ſ																

Recreation Facilities																						Am	enit	ies			Aqı	atic	s F	Passi	ve /	Sup	port	Facil	lities			Inf	rastru	cture
	Acres	Baseball Fields	Softball Fields	Basketball Court	Basketball Indoor Court	Soccer Fields	Backstops	Mulit-purpose fields	Racquetball Courts	Tennis Courts	Volleyball Courts (Sand)	Pickleball Courts	Climbing Boulders/Rock Feat.	tain Bike	Hike and Bike Trail (miles)	Nature Trail (miles)	Playground units	Horseshoe Pits	Driving Range	Golf Holes	Disc Golf Course	Jogging Trail	Cricket	Camping Sites	Stocked Fishing Pond	Fishing Pier	Splash Pad	Eitnoss /I an Dool	Scuipure	Large Pavilions	Small Pavilions	Picnic Units	BBQ Grills	Drinking Fountains	Memorial Monument	Lakes or Ponds	Concession Bldg.	Restroom Bldgs	Off Street Parking	Handicapped Parking
<b>Recreation Center at Towne Lake</b>	60				1			Ĩ	2			2				0.56	1					ĺ	Ĩ									2		2					83	3
Old Settler's Recreation Center	5.8				2							3																				1		2					50	4
Old Settler's Aquatic Center	1.1																											1				6	3	1			1	1	29	2
Senior Recreation Center	28															0.1		2																2					92	4
Senior Pool																												1											28	4
Juanita Maxfield Aquatic Center	6																											1				3		1			1	1	S	
Apex Centre					1																							1 1									1	1	327	9
Subtotal	100.9				4				2			5				0.66	1	2										2 3				12	3	8			3	3	609	26



A. Hardy Eubanks, Jr. - 10.44 acres Al Ruschhaupt Soccer Complex - 96 acres Alex Clark Memorial Disc Golf - 18 acres Ash Woods - 10.7 acres Aviator - 10 acres Bonnie Wenk - 216 acres Brinkman Tract - 232 acres Carey Cox Memorial - 10 acres Central Park - 0.5 acres Cottonwood - 3.2 acres Crape Myrtle World Collection - 7.2 acres Creekside Park - 2.3 acres Crescent Park - 2.2 acres Day Labor Plaza - 0.5 acres Douglas Property - 356.54 acres Dowell Property - 269.53 acres Dwayne Howell Meditation Garden - 1 acre Dr. Charles McKissick - 7 acres Dr. Glenn Mitchell Memorial - 1 acre Dr. Mack Hill - 17.9 acres E. A. Randles - 30 acres Erwin Park - 212 acres Ezra Lee (Tinker) Memorial - 1.5 acres Falcon Creek - 11.6 acres Finch Park - 32.4 acres Fitzhugh - 1.2 acres Gabe Nesbitt Community Park - 160 acres George Webb - 11.38 acres Gray Branch - 219.25

Hill Top - 10.2 acres Horizon - 6 acres Inspiration - 10 acres **Jim Ledbetter** - 10 acres John M. Whisenant - 9.9 acres Juanita Maxfield Aquatic Center - 6 acres K-9 Corral Dog Park - 1 acre Mary Will Craig - 10 acres McKinney Soccer Complex at Craig Ranch - 65 acres Millie Cooper Park - 1.3 acres Murphy - 1 acre North Park - 15 acres Oak Hollow Golf Course - 147 acres **Old Settler's Park** - 29 acres Ottoway - 70 acres Prestwyck - 10 acres **Recreation Center at Towne Lake** - 60 acres Robinson Ridge - 15 acres Rowlett Creek - 20.7 acres Senior Recreation Center - 28 acres Serenity - 16.8 acres Tom Allen, Jr. - 6 acres Towne Lake - 229.77 acres Valley Creek - 5 acres W.B.Finney-13.3 acres Wattley - 9 acres Winniford - 6.98 acres Veterans Memorial - 1.5 acres



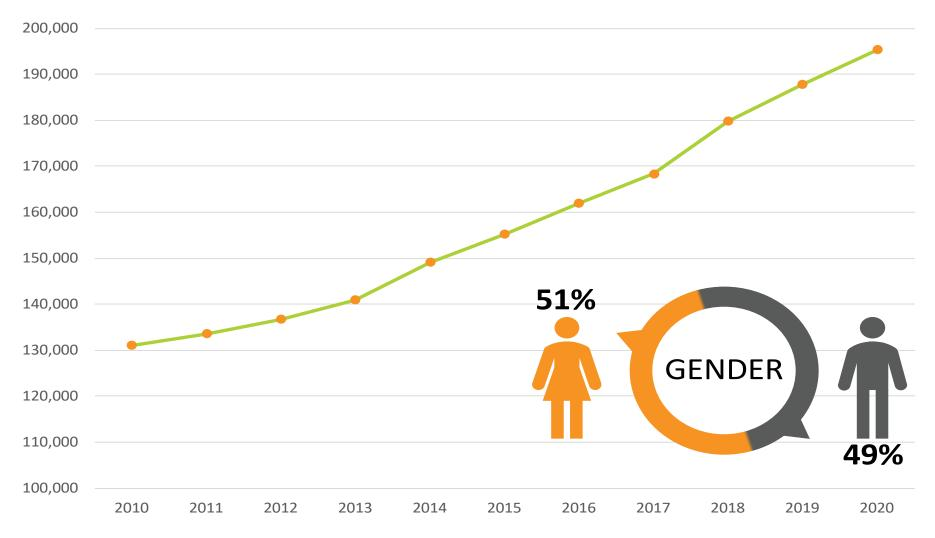
# Population & Demographics



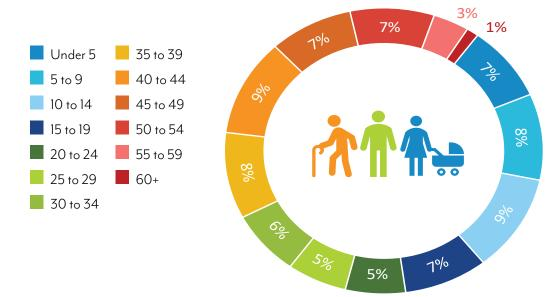
The population of a community can be evaluated in a variety of ways for purposes of park planning – both physically and socially. The offering of public parks and facilities is based in part on the consumption characteristics of the residents. This is certainly true in planning for recreational needs within McKinney. The location, size, and amenities of parks should be based on the density and distribution of the population as recipients of these services. In order to assist in forecasting the future park and recreation needs throughout the City, this section provides information on some particular characteristics of the McKinney today.

The population mix in McKinney has measurably changed over the past 10 to 15 years. As one of the fastest growing cities in America, McKinney has reached 214,035 residents, as of 2022. This has been seen through increased population in all sectors of town. McKinney also serves as the county seat for Collin County, which brings visitors to town year-round. This Parks Master Plan aims to meet the current and future demographic needs throughout McKinney's park system.

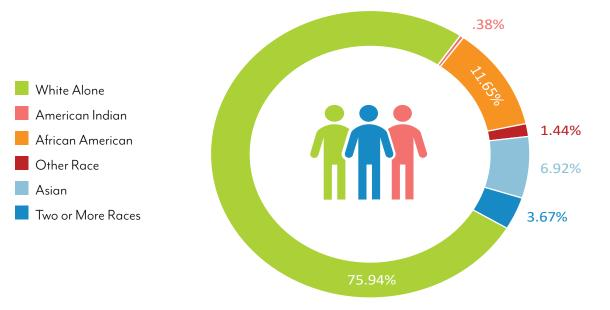
#### **POPULATION GROWTH**




#### **POPULATION BY AGE**



#### **POPULATION BY SINGLE-CLASSIFICATION RACE**





Family Households

**Non-Family Households** 


#### HOUSING UNITS BY TENURE

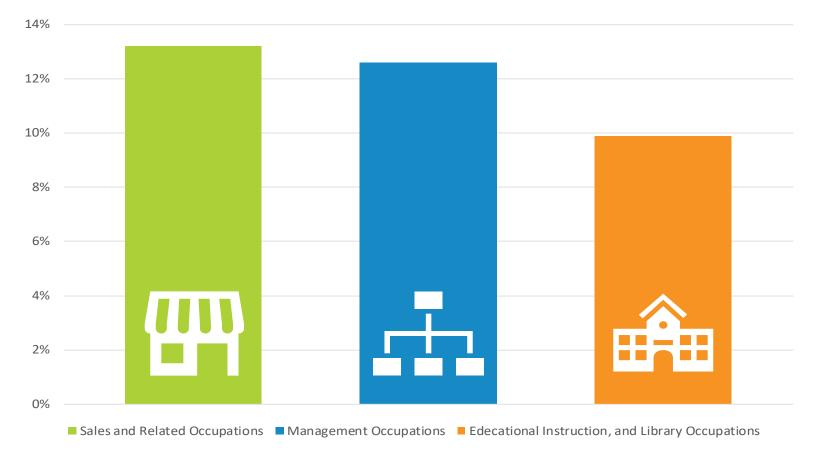
### MEDIAN RENT & MORTGAGE



#### 67% Owner Occupied

33% Renter Occupied





#### **TOP OCCUPATIONS**



# STANDARDS

When the Dunaway team evaluated the current park system in McKinney, it was important to understand the range of parks, facilities, and open space areas utilized for recreation. A key part of this evaluation was comparing the needs of the present population, as well as considering future growth expected. This Parks Master Plan includes some traditional standards established by the National Recreation and Park Association (NRPA), especially applicable to growing communities like McKinney.

The NRPA standards have been the most widely accepted and used standards throughout the United States for decades. This section includes a comparison of McKinney's current park system to NRPA standards based upon park acreage per population, as well as recreational facilities per population. Some additional criteria for the DFW area has also been applied for facility standards.

# **CRITERIA FOR STANDARDS**

As acknowledged in their publications through the years, the NRPA recognizes the importance of establishing and using park and recreation standards as:

- $\checkmark$  A national expression of minimum acceptable facilities for the citizens of urban and rural communities
- A guideline to determine land requirements for various kinds of park and recreation areas and facilities
- A basis for relating recreation needs to spatial analysis within a community wide system of parks and open spaces
- One of the major structuring elements that can be used to guide and assist regional development
- A means to justify the need for parks and open space within the overall land use pattern of a region or community

The purpose of the NRPA standards is to present park and recreation space guidelines that are applicable for planning, acquisition, and development of parks systems. These standards should be viewed as a guide by those municipalities that use them. The standards are to be coupled with the expertise of park planners when evaluating a community to which they are applied. Variations in the standards can also be established to reflect the unique social and geographical conditions of the community.

# PARK CLASSIFICATION SYSTEM

In analyzing McKinney's current parks and open space system, it is important to identify the functional classification of each of the City's parks. While each park in the City is unique in its own right, each can also be assigned to one of five (5) categories.

**Neighborhood Parks** are typically between 10 and 15 acres in size and serve their surrounding neighborhoods. These parks are usually accessible by walking or bicycling and are typically spaced based on a 1/4 to 1/2 mile service radius. Neighborhood parks constitute the core of the parks system and generally serve 3,000 to 4,000 residents. As a rule of thumb, most neighborhood parks may include benches, picnic tables, basketball courts, multi-purpose fields (for formal practice and/or informal play), and backstops.

**Community Parks** are larger than neighborhood parks, typically 25 to 100+ acres in size and have more amenities. Although these parks often serve specific neighborhoods, it is ideal to evenly distribute these parks across the City so that they are easily accessed by all residents. The ideal distribution is such that all residents are within a 1 to 2 mile radius of a community park. Typically, community parks will have all of the amenities of a neighborhood park (playgrounds, pavilions, open areas for free play, trails, basketball courts, multi-purpose practice fields, backstops, etc.), but with the addition of amenities such as lighted competitive athletic fields, larger areas of open space for free play, natural areas, and restrooms. Quite often, community parks will include special facilities such as recreation centers and skateboard parks.

**Special Purpose Parks** include 1 - 3 acre pocket parks, 1 - 2 acre trailheads, 0.25 - 1 acre plazas, athletic complexes, and practice fields. They also include "special interest" parks that are not otherwise part of another neighborhood or community parks. Examples of special purpose parks include dog parks, skate parks, or any other type of park designed to accommodate a limited number of specific recreation activities. While parks less than 5 acres are typically discouraged because they are often difficult to maintain efficiently, small park areas are often necessary to serve special purposes. Smaller parks are also desirable in urbanized areas, such as downtown.


Linear Parks & Open Spaces are built connections or natural corridors that link parks together. Typically, the linear park is developed for one or more modes or recreational travel such as walking, jogging, biking, in-line skating, hiking, horseback riding, and canoing. NRPA does not have any specific standards for linear parks other than they should be sufficient to protect the resources and provide maximum usage. Greenbelt corridors typically following creeks, railroads, or utility lines and in unique situations as part of the roadway system. Greenbelts usually contain trails and are ideal for providing alternative, non-motorized transportation to parks, schools, neighborhoods, libraries, retail, and major destinations. Other than providing connections, these parks provide recreational value by themselves. In addition, greenbelts along creeks have the added benefit of providing habitat and migration/movement corridors for wildlife. They also provide opportunities for improving watershed management in an aesthetically pleasing and sustainable manner.

**Regional Parks** are very large multi-use parks that serve several communities within a particular region. They range in size from 100 to 500 acres (and above) and serve those areas within a one hour driving distance. The regional park provides both active and passive recreation, with a wide selection of facilities for all age groups. They may also include areas of nature preservation for activities such as sight-seeing, nature study area, wildlife habitat, and conservation areas. NRPA standards for regional parks vary due to the specific site and natural resources.

# NRPA Park Acreage Guidelines

Туре	Size/Acres	Service Area*	Acres per 1,000 Population
Neighborhood Park	1–15 Acres	One Neighborhood ¼ to ½ Mile Radius	1.0-2.0 ac/1,000
Community Park	16-99 Acres	Several Neighborhoods 1 to 2 Mile Radius	5.0-8.0 ac/1,000
Regional Park	500+	Several Communities Within 1 Hour Driving	Variable
Special Purpose Park	Varies Depending on Desired Size	No Applicable Standard	Variable
Linear Park & Open Space	Sufficient Width to Protect the Resource and Provide Maximum Usage	No Applicable Standard	Variable

\* The graphic on page 89 illustrates the service areas of each park facility in McKinney's existing system.



#### NRPA Park Acreage Guidelines Compared to Current Population

		NRPA Guidelines for 2022 Population of 206,650	Difference Between NRPA Guidelines and Existing McKinney Parks
Classification	Existing Acreage	Range	Range
Neighborhood Park	267.91	206.65 - 413.3	61.26 - (145.39)
Community Park	993.17	1,033.25 - 1,653.2	(40.08) - (660.03)
Special Purpose Park	243.5	n/a	n/a
Linear Parks & Open Space	1,482.4	n/a	n/a
Total:	2,997.01	1,239.9 - 2,066.5	1,757.11 - 930.51

For the current population of approximately 206,650, McKinney is at or below standards for providing neighborhood and community parks. The total parkland acreage of Mckinney exceeds the NRPA standard.

#### NRPA Park Acreage Guidelines Compared to Future Population (2029)

	_	NRPA Guidelines for 2029 Population of 262,090	Difference Between NRPA Guidelines and Existing McKinney Parks
Classification	Existing Acreage	Range	Range
Neighborhood Park	267.91	262.09 - 524.18	5.82 - (256.27)
Community Parks	993.17	1,310.45 - 2,096.72	(317.28) - (1,103.55)
Special Purpose Park	243.5	n/a	n/a
Linear Parks & Open Space	1,492.4	n/a	n/a
Total:	2,997.01	1,572.54 - 2,620.9	1,424.47 - 376.11


For the projected 2029 population of 262,090, McKinney is below standards for providing neighborhood and community parks. The total parkland acreage of McKinney will still exceed the NRPA standard in the projected 2029 estimates.

### Facility Development Standards Applied to McKinney

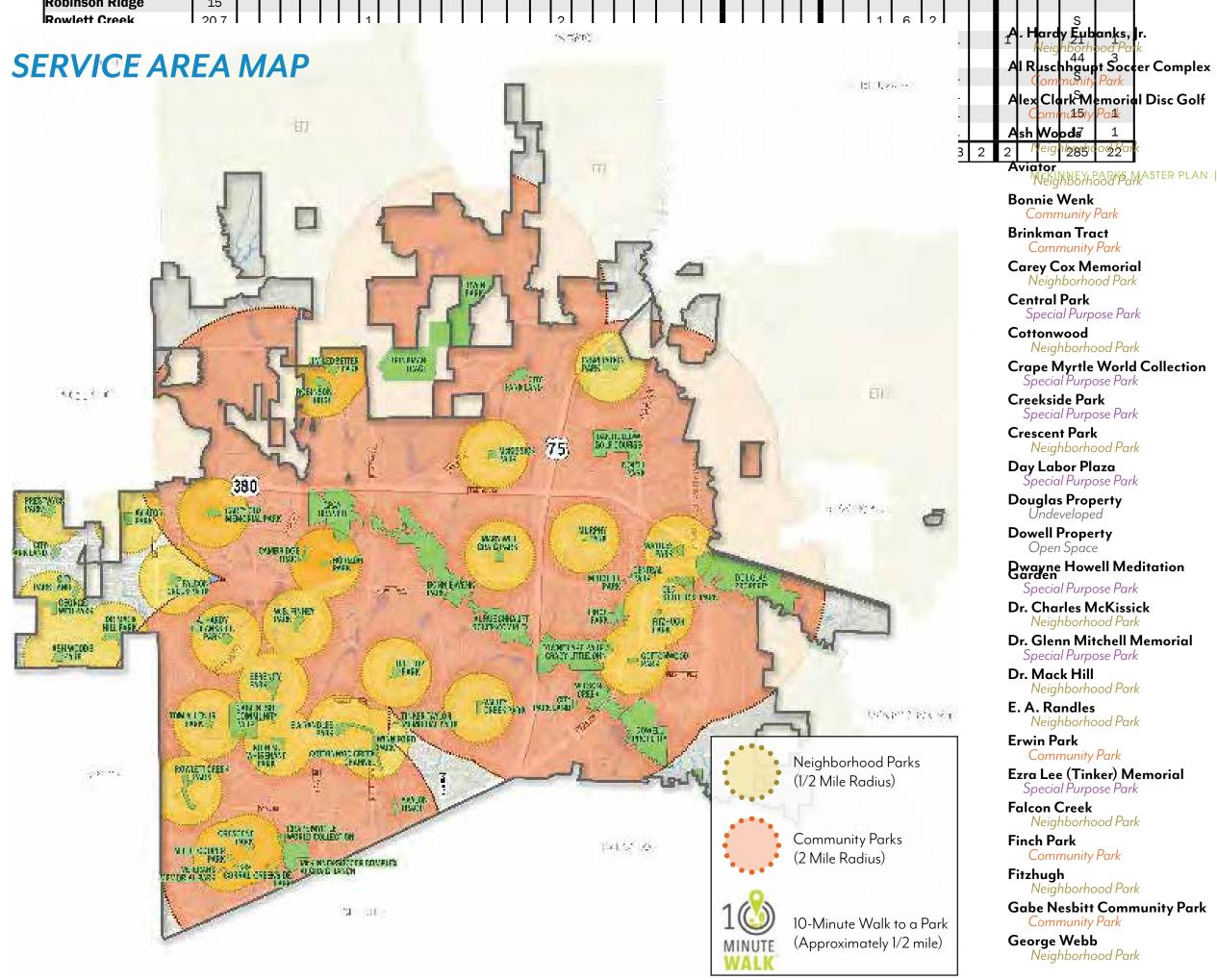
Activity/Facility	Recommended Guidelines: Facilities Per Population	Existing Facilities in McKinney	Recommended Guidelines: Facilities for 2022 Population of 206,650	Recommended Guidelines: Facilities for Projected 2029 Population of 262,090
Baseball Fields	1 per 4,000 <sup>1</sup>	11	51	65
Basketball Courts (Outdoor)	1 per 5,000²	19	41	52
Pavilion/Picnic Shelter	1 per 3,000 <sup>1</sup>	73	69	87
Picnic Tables	1 table per 300²	263	689	873
Playgrounds	1 area per 1,000²	67	206	262
Recreation Center	1 SF per person <sup>1</sup>	170,000	206,650	262,090
Soccer Fields (League)	1 per 4,000 <sup>1</sup>	21	51	65
Softball Fields	1 per 4,000 <sup>1</sup>	11	51	65
Swimming Pool (Outdoor)	1 per 20,000²	5	10	13
Tennis Courts	1 court per 2,000 <sup>2</sup>	24	103	131
Trails	1 mile per 4,000 <sup>2</sup>	78	51	65
Volleyball Courts (Outdoor)	1 per 5,000²	3	41	52

<sup>1</sup> Dunaway recommendation for high use by Youth Sports.

<sup>2</sup> Facility guidelines from NRPA guidelines as well as DFW area standards.



McKINNEY PARKS MASTER PLAN | 93



**Gray Branch** Open Spac

Wilson Creek Softball **Towne Lake Disc Golf** 

Subtotal Hill Top

Neighborhood Park Horizon Neighborhood Park

Inspiration Neighborhood Park

Jim Ledbetter Neighborhood Park

> John M. Whisenant Neighborhood Park

Juanita Maxfield Aquatic Center Recreation Facility

K-9 Corral Dog Park Special Purpose Park

Mary Will Craig Neighborhood Park

Millie Cooper Park Neighborhood Park

McKinney Soccer Complex at Craig Community Park

Murphy Neighborhood Park

North Park Community Park

Oak Hollow Golf Course Special Purpose Park

**Old Settler's** Community Park

Prestwyck Neighborhood Park

**Recreation Center at Towne Lake** Recreation Facility

**Rowlett Creek** Neighborhood Park

Robinson Ridge Neighborhood Park

Senior Recreation Center Recreation Facility

Serenity Neighborhood Park

Tom Allen, Jr. Neighborhood Park

Towne Lake Community Park

Valley Creek Neighborhood Park

W. B. Finney Neighborhood Park

Wattley Neighborhood Park

Winniford Neighborhood Park

**Veterans Memorial** Special Purpose Park

MCKINNEY PARKS MASTER PLAN | 94

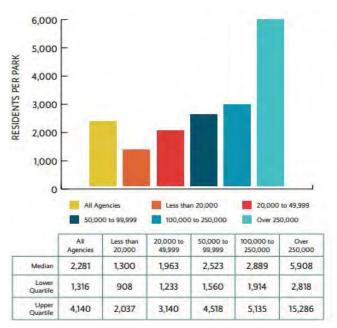
### NRPA 2020 AGENCY PERFORMANCE REVIEW NATIONAL BENCHMARKING TOOL



NRPA Park Metrics is the most comprehensive source of data standards and insights for park and recreation agencies across the country. Agencies use these to compare their agency to others to gain more funding support, improve operations, and better serve their community. The following charts were from the National Recreation and Park Association 2020 Agency Performance Review.

#### **Residents per Park**

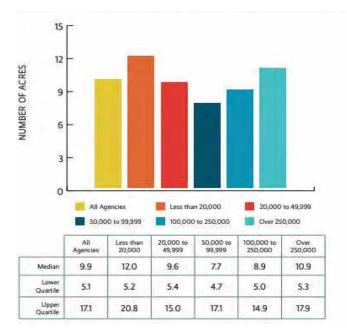
There is typically one park for every 2,281 residents.



McKinney currently has approximately 1 developed park per 4,130 residents as of 2022.

#### Acres of Parkland per 1,000 residents

The typical park and recreation agency has 9.9 acres of parkland per 1,000 residents in the jurisdiction



McKinney currently has approximately 11 acres of parkland per 1,00 residents as of 2022.

#### Outdoor park and recreation facilities – Prevalence and Population per Facility



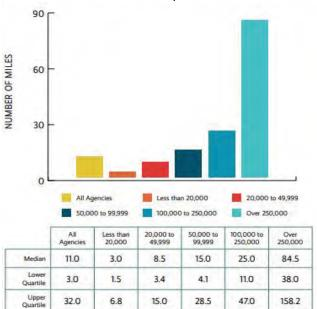
94% of agencies offer playgrounds and there is typically one playground for every 3,750 residents. Refer to page 93 for the facility standard comparison in McKinney.

Types of Facilities			Medi	an Number	of Residents	per Facility	
				Pop	ulation of Ju	urisdiction	
	Percent of Agencies	All Agencies	Less than 20,000	20,000 to 49,999	50,000 to 99,999	100,000 to 250,000	Over 250,000
Playgrounds	93.9%	3,750	2,523	3,157	3,859	4,623	8,291
Basketball courts	86.5	7,400	4,090	7,067	8,557	8,792	11,468
Tennis courts (outdoor only)	81.1	5,004	2,922	4,347	6,242	5,589	9,224
Diamond fields: baseball - youth	78.3	6,779	3,396	5,132	7,222	12,293	19,286
Diamond fields: softball fields - adult	64.8	13,510	5,072	10,849	15,500	26,714	30,511
Rectangular fields: multi-purpose	64.5	8,150	4,683	7,297	10,467	13,233	15,527
Dog parks	62.9	45,899	10,000	28,132	58,000	99,707	135,457
Diamond fields: softball fields - youth	59.0	11,511	5,691	9,785	12,000	23,220	44,398
Diamond fields: baseball - adult	52.8	19,518	7,804	17,185	22,876	47,754	46,196
Swimming pools (outdoor only)	50.9	35,837	8,023	25,107	45,825	64,250	84,884
Tot lots	47.6	11,173	6,998	10,900	11,200	20,715	27,284
Community gardens	47.2	29,273	7,914	22,562	50,000	66,645	102,625
Rectangular fields: soccer field - youth	46.9	7,325	3,294	4,833	9,085	12,875	29,559
Multiuse courts - basketball, volleyball	43.1	19,814	7,866	20,040	22,250	34,565	66,967
Rectangular fields: soccer field - adult	40.7	12,446	7,665	10,576	16,644	20,478	22,485
Skate parks	38.2	49,500	10,118	29,491	62,567	107,773	232,297
Rectangular fields: football field	37.2	26,771	7,500	16,971	32,420	44,580	114,831
Multi-purpose synthetic fields	19.4	49,493	8,530	22,000	51,110	61,250	118,791
Ice rinks (outdoor only)	17.4	18,526	9,860	13,542	29,830	122,902	422,692
Rectangular fields: lacrosse field	11.4	27,500	6,690	14,605	29,046	60,155	144,398
Rectangular fields: cricket field	11.0	133,045	ISD	29,228	59,227	105,715	389,255
Overlay fields	8.0	14,887	3,771	8,468	9,774	36,348	104,684
Rectangular fields: field hockey field	3.4	27,418	ISD	19,135	39,514	91,941	316,067

#### **Miles of Trails**

The typical park and recreation agency manages or maintains 11 miles of trails. McKinney currently has 70+ miles of trails that the city maintains.





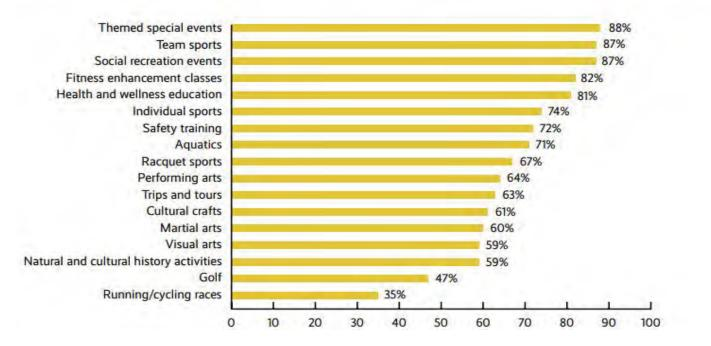
#### Indoor Park and Recreation Facilities – Prevalence and Population per Facility

61% of agencies have a recreation center and there is typically one recreation center for every 31,141 residents. McKinney currently has approximately one recreation center for every 51,660 residents.

Types of Facilities	5		Mediar	n Number of I	Residents per	Facility	
			1	Popul	ation of Juris	diction	
	Percent of Agencies	All Agencies	Less than 20,000	20,000 to 49,999	50,000 to 99,999	100,000 to 250,000	Over 250,000
Recreation centers	61.0%	31,141	8,916	25,716	40,898	49,999	64,392
Community centers	59.7	28,939	9,601	26,280	42,491	54,042	93,302
Senior centers	40.9	60,513	12,209	32,639	68,701	123,988	318,255
Performance amphitheaters	35.0	62,475	10,812	30,577	57,304	112,611	385,525
Nature centers	29.3	109,796	10,816	35,854	65,000	125,000	381,434
Stadiums	17.9	66,972	8,625	24,910	59,074	134,557	321,434
Ice rinks	14.8	53,000	9,028	26,500	56,847	100,867	310,925
Teen centers	13.8	64,000	13,622	28,400	60,268	138,101	390,918
Arenas	7.5	57,711	8,148	24,736	61,556	110,168	405,201

#### Programming offered by park and recreation agencies

Nearly nine in ten agencies offer themed special events, team sports, and social recreation events.



#### Targeted programs for children, seniors, and people with disabilities

Nearly four in five agencies offer programs specifically targeted to seniors.

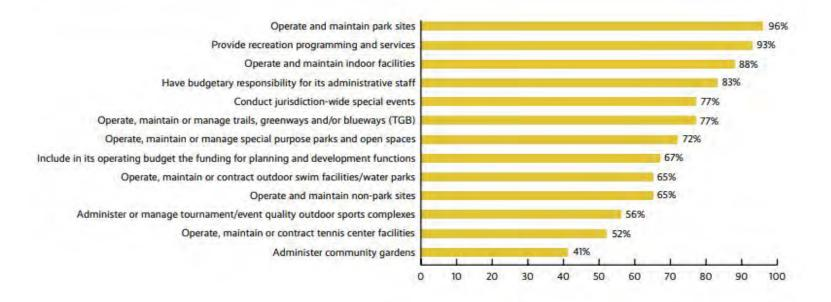
	Percent of Agencies	Less than 20,000	20,000 to 49,999	50,000 to 99,999	100,000 to 250,000	Over 250,000
Summer camp	83%	62%	89%	91%	89%	90%
Specific senior programs	78	66	78	86	86	79
Specific teen programs	65	48	64	73	71	77
Programs for people with disabilities	62	32	61	70	83	75
After-school programs	57	50	44	60	63	73
STEM programs	54	34	52	56	61	69
Preschool	36	25	43	40	39	33
Before-school programs	20	16	20	26	20	21
Full daycare	8	5	8	11	6	13



#### Key responsibilities of park and recreation agencies

Nearly nine in ten agencies operate and maintain indoor facilities.





#### Other responsibilities of park and recreation agencies

A third of all agencies operate, maintain, or contract tourism attractions, golf courses, and/or amphitheaters.

Operate, maintain or contract tourism attractions	34%
Operate, maintain or contract golf courses	33
Manage large outdoor performance amphitheaters	33
Operate, maintain or contract indoor swim facilities/water parks	31
Administer or manage farmers markets	19
Administer or manage tournament/event quality indoor sports complexes	18
Operate, maintain or contract campgrounds	18
Maintain, manage or lease indoor performing arts centers	17
Administer or manage professional or college-type stadiums/arenas/racetracks	9
Maintain or manage beaches (inclusive of all water-body types)	9
Manage or maintain fairgrounds	5
Operate, maintain or contract marinas	5



# Needs Assessment





A primary focus in preparing this updated Parks Master Plan was to conduct a needs assessment that clearly identified priorities for the overall park system. To this end, the Dunaway team and City staff facilitated a series of key meetings to get input on the desires and needs for park improvements throughout McKinney.

The first step involved interacting with Parks and Recreation staff in a series of discussions about the current state of the parks system and the range of future needs. City staff also shared with the Dunaway team the previous citizen survey information related to parks and recreation. From this information, Dunaway then facilitated a work session with staff to get specific input on park needs in McKinney over the next 5 to 10 years.


The next step involved the Dunaway team interacting (in a virtual meeting) with the Park Board and McKinney Community Development Corporation on current trends in recreation that are impacting McKinney. Both groups shared their thoughts on park needs in an open discussion, with City staff in attendance to interact with the group.

The final step involved the specific ranking of priorities for both outdoor and indoor recreation. Separate rankings were performed by the Park Board, Community Development Corporation, City staff, and the Dunaway team. These priorities were reviewed and confirmed in a follow-up meeting with all parties. This overall process led to clear priorities for McKinney's parks system over the next five to ten years.

# SAMPLE PRIORITY ITEMS

As a starting point, the Dunaway Team provided the city a list of park program items to be considered within McKinney's park system. This list became the basis for the city identifying priority needs for future development.

- Splashpad / Sprayground
- Aquatic Center (Indoor)
- Aquatic Center (Outdoor)
- Multi-Generational Center
- Additional Recreation Center
- Hike & Bike Trails
- Soft Nature Trails
- Paddling Trails
- Baseball Fields
- Softball Fields
- Soccer Fields
- Lacrosse Fields
- Rugby Fields
- Cricket Fields
- Basketball Courts (Outdoor)
- Tennis Courts
- Football Field Golf Course
- Batting Cages
- Multipurpose Sports Fields
- Additional Practice Fields
- Sand Volleyball Courts



- Golf Course
- Batting Cages
- Multipurpose Sports Fields
- Additional Practice Fields
- Sand Volleyball Courts
- Pickleball Courts
- Disc Golf Course
- Additional Lighting in Parks
- Playgrounds
- Shade to Park Playgrounds
- Pavilions
- Picnic Areas
- Special Event Infrastructure (Stage, Power, Audio, Wi-Fi, etc)
- Benches / Seating Areas
- Amphitheater
- Outdoor Exercise Equipment
- Restrooms
- Pond with Fishing Pier
- Dog Park
- Skate Park
- Community Gardens
- Nature Center / Nature Preserve
- Open Space / Natural Areas

- Wildlife / Plant Education Stations
- Camping Facilities
- Equestrian Center & Trails
- Mountain Bike / BMX Stations
- Added Shade in Parks (Trees, Covered Picnicking, Bleachers, etc.)
- Public Art





# Priority Rankings

At the completion of the needs assessment phase, a method of ranking priorities was implemented. This method included using specific input from the Park Board, Community Development Corporation, City Staff, and the Dunaway team.

The following weighted values were assigned to each:

#### Park Board (35%)

The specific needs and requests by the Park Board based upon regular insight and guidance for McKinney's overall parks system

#### **Community Development Corporation (35%)**

The specific parks and recreation needs in McKinney as identified by the appointed Community Development Corporation

#### City Staff (20%)

The specific needs as identified by City staff based upon park resources, recreation programs, and demands upon resources

#### Dunaway Team (10%)

The specific recommendations by the Dunaway team based upon assessing the unique needs of the McKinney community, current park resources, demographic profile, and growing trends for recreational resources

The results of the priority ranking were tabulated into three categories: High Priority, Moderate Priority, and Low Priority. The tables on the following pages provide a summary of these priorities for McKinney.

### **Priority Rankings - Outdoor Facilities**

Rank	High Priorities	High
1	Trails	•
2	Downtown Park	•
3	Multi-Use Fields	•
4	Lighting in Parks	•
5	Restroom / Concessions	•
6	Outdoor Fitness	•
7	Shade Structures	•
8	Special Events	•
9	Pavilions	•
10	Wayfinding / Signage	•
11	Nature Preserve	<u>م</u>
12	Practice Fields	٠
13	Soccer Fields	•

Rank	Moderate Priorities	Moderate
14	Playgrounds	+
15	Learning Center	•
16	Dog Park	•
17	Public Art	•
18	Fishing Piers	• • · · · · ·
19	Technology in Parks	•
20	Waterpark	
21	Softball Fields	•
22	Baseball Fields	

# **Priority Rankings - Indoor Facilities**

Rank	High Priorities	High	Rank	<b>Moderate Priorities</b>	Moderate
1	Expand Recreation Center	•	3	Indoor Athletic Center	•
2	Adult / Senior Center	•	4	Nature & Event Center	•
			5	New Recreation Center	•



# Implementation



McKinney has been a leading community in North Texas for both the quality and diversity of its parks system. This has been seen in building and maintaining a park system that coincides with its quality of life. In order to keep this going in the future, City staff and leaders realize the importance of outlining an organized strategy for funding capital improvements across the entire park system. It will take a collective effort by staff and elected officials to keep up with new park development, as well as reinvestment in older parks.

To fund the various capital improvements throughout the City on an annual basis, McKinney has the opportunity to pursue a wide range of other funding sources to bolster the City's financial resources. Some of the sources could be part of the overall implementation budgets, realized through shared capital costs and even long-term partnerships for operation and maintenance costs. Great park systems across the country use these creative sources in maintaining an exceptional parks system.

Each park and its program for improvements has been broken out in three (3) categories – Restore, Enhance, and Re-imagine. These categories address the following:

**Restore:** provide new investment to update dated park features that are beyond their life cycle

**Enhance:** provide new and updated park elements to expand the recreational offerings within the park

**Re-imagine:** create a completely new vision and program for redevelopment of the park

### **POSSIBLE FUNDING SOURCES**

#### 1. Advertising

This funding source comes from the sale of advertising on park and recreation related items such as the city's program guide, on scoreboards, and other visible products or services.

#### 2. Corporate Sponsorships

This funding source comes from corporations that invest in the development or enhancement of new or existing facilities. Sponsorships are also successfully used for special programs and events.

#### 3. Collin County Project Funding Assistance

This funding source assists local jurisdictions in advancing parks & trails developments. The project's proposed goals must be similar to and advance the mission in the Collin County Parks and Open Space Strategic Plan.

### 4. Fees / Charges

This funding source comes from fees for use of a facility or participation in a city sponsored recreational program.

#### 5. Foundations / Gifts

This funding source comes from tax-exempt organizations who give donations for specific facilities, activities, or programs. These may include capital campaigns, fundraisers, endowments, sales, etc.

### 6. General Fund

This funding source can provide for annual capital programs, improvements, and infrastructure upgrades.

### 7. General Obligation Bonds

This funding source comes from bond programs approved by the citizens for capital improvements within the parks system.

### 8. Grants - TPWD Outdoor Program

This funding source comes from grants for the acquisition and development of outdoor recreational facilities.

#### 9. Grants - TPWD Recreational Trails Program

This funding source comes from grants for the development of new trails or trail extensions.

#### 10. Grants - Transportation Enhancement

This funding source comes from grants for the development of new trails or trail extensions (TCOG / TXDOT).

#### **11. Interlocal Agreements**

This funding source comes from contractual agreements with other local units of government for the joint-use of indoor or outdoor recreational facilities.

#### 12. Irrevocable Trust

This funding source comes from individuals who leave a portion of their wealth for a trust fund. The fund grows over a period of time and is available for the city to use a portion of interest to support specific park facilities as designated by the trustee.

### 13. Land Trusts

Land trusts provide a valuable service to municipalities across the country in helping to acquire natural areas, open space, and other land for public use. Typically, land trusts not only assist in funding land acquisition but also assist in managing the transaction and financing. Often, each land trust will have a specific set of requirements for the types of land they are willing to help acquire and/or how that land will be used. The Texas Land Trust Council can be contacted for more information.

#### 14. Naming Rights

This funding source comes from leasing or selling naming rights for new indoor facilities or signature parks.

#### **15. Parkland Dedication**

This funding source comes from private developers who give land or money for public parks.

### 17. Park Improvement Fees

This funding source comes from fees assessed for the development of residential properties with the proceeds to be used for the development of parks and recreation centers.

#### 18. Partnerships

This funding source comes from public/public, public/private, and public/not-for-profit partnerships.



### 19. Permits (Special Use Permits)

This funding source comes from allowing other parties to use specific park property that involves financial gain. The city either receives a set amount of money or a percentage of the gross from the service that is being provided.

### 20. Private Donations

This funding source comes from private party contributions including funds, equipment, art, and in-kind services.

### 21. Reservations

This funding source comes from revenue generated from reservations of parks and facilities. The reservation rates are fixed and apply to group shelters, meeting rooms, and sports fields.

### 22. Revenue Bonds

This funding source comes from bonds used for capital projects that will generate revenue for debt services where fees can be set aside to support repayment of the bond.

### 23. Safe Routes to School (SRTS)

ISRTS is associated with the FAST Act as a set-aside program under the Surface Transportation Block Grant Program (STBG). SRTS funds are meant to assist local municipalities in funding projects that improve connectivity and access to schools. Eligible bicycle and pedestrian projects include bicycle lanes, crosswalks, separated bicycle lanes, and signed bicycle routes, among others.

### 24. Sales / 4B Tax (1/2 Cent)

This funding source is McKinney's primary funding source that comes from a voter approved sales tax that goes toward parks and recreational improvements.

#### **25. Special Fundraisers**

This funding source comes from annual fundraising efforts to help toward specific programs and capital projects.

### 26. Tax Increment Financing / Public Improvement Districts

These related tools allow a development district to divert a portion of its property taxes to fund infrastructure improvements within its area. This can include plazas, pocket parks, linear parks, and other types of facilities.

#### 27. Tree Mitigation Funds

The source of such a fund results when a city levies fines against developers for removing quality trees for development. The revenue generated is used to plant trees and to irrigate city properties, thereby enhancing the community.

### 28. Volunteerism / In-Kind Donations

This funding source provides indirect revenue support when groups or individuals donate time to help construct specific park improvements (signs, playgrounds, nature trails, etc.)



### **DESCRIPTIONS FOR ACTION PLAN PRIORITIES**

#### **HIGH PRIORITY ITEMS**

#### 

As the top priority, expand trail offerings within parks and throughout the entire community. Some existing parks can benefit from new trail connections or loops to serve daily users. Place high priority on the preservation and conservation of drainage corridors including the beautiful Wilson Creek. As future parks get developed, provide new trails in neighborhood parks, community parks, and greenbelt corridors.

#### **2 DOWNTOWN PARK**

Add a new downtown park that strategically supports the civic and economic activities year-round. This park can host festivals and events for local residents and tourists.

#### **3 MULTI-USE FIELDS**

As space allows, add new multi-use fields into existing parks. These help serve various sports groups that require different size fields.

#### **4** LIGHTING IN PARKS

New lighting in parks can include sports field lighting, security lighting, parking lot lighting, recreation area lighting, and lighting of high-use trail areas.

#### 5 RESTROOM/CONCESSION

Add and/or upgrade restroom/concession buildings to serve sports complexes and high-use parks. These buildings can also be designed to complement the theme of the overall park.

#### **6** OUTDOOR FITNESS

In select areas, add outdoor fitness stations for daily park users. These are very popular along trails for specific training and exercise.

#### **7** SHADE STRUCTURES

Adding shade structures can include new shade over playgrounds and group areas, to shade at trailheads and plazas.

#### **8** SPECIAL EVENTS

New infrastructure for special events can include electrical services, great lawn areas, performance pads/stages, and service access for vehicles.

#### 9 PAVILIONS

New pavilions can range from small structures in neighborhood parks, to larger group pavilions to accommodate sizeable groups for weddings, reunions, and birthdays. Pavilions can also be rentable, helping cover annual O&M costs.

#### 10 WAYFINDING/SIGNAGE

New signage in parks can serve many benefits including entry monuments, park information, interpretative areas, trail routing, and strong branding for the entire park.

#### **11 NATURE PRESERVES**

Provide a nature preserve for enjoyment of beautiful resources in McKinney. Preservation of natural areas helps maintain riparian habitats, reduce problems with flooding, expand nature education, and offer immersive experiences for visitors.

#### **12 PRACTICE FIELDS**

Add practice field areas in existing parks where space will allow. This helps distribute useable areas throughout the City for various sports groups.

#### **13** SOCCER FIELDS

Add new lighted soccer fields in sports complexes, large enough to allow different striping for certain field sizes.

#### **MODERATE PRIORITY ITEMS**

#### PLAYGROUNDS

Add new playgrounds within new park developments, and updated playgrounds as required in existing parks.

#### **15** LEARNING STATIONS

Add interpretive learning stations in natural areas, along portions of trails, and in parks that have unique cultural history.

#### 16 DOG PARK

Update existing dog parks and selectively add new dog parks in appropriate park settings within the City.

#### **17** PUBLIC ART

Add creative public art in various forms to existing parks and new park developments. This includes individual pieces, interactive spaces, wall murals, and annual local artist displays.

#### **18 FISHING PIERS**

Add fishing piers in parks that have sizable ponds or lakes. These can also serve as scenic lookouts along continuous trail systems.

#### **19 TECHNOLOGY IN PARKS**

Continue to add provisions for technology in parks throughout the City, including Wi-Fi and public information links for park users.

#### **20 WATERPARK**

Add a new outdoor waterpark for full range aquatic recreation.

### **21 SOFTBALL FIELDS**

Upgrade existing softball fields in sports complexes, and add new softball fields in future large park developments.

#### **22** BASEBALL FIELDS

Upgrade existing baseball fields in sports complexes, and add new baseball fields in future large park developments.

# A. Hardy Eubanks, Jr. Park

Classification: Neighborhood Park

Acres: 10.44

Address: 1501 Round Hill Rd

Last Update: 2020 (new playground/pavilion renovation)

#### Purpose of the Park:

This park provides neighborhood recreation and joint use activities with Bennet Elementary School (MISD).



CIP Summary						
	Master Plan	DD / CD	Restore	Enhance	Re-Imagine	Review
	No	No		$\checkmark$	$\checkmark$	NA

Summary of Priorities		
Restore	Enhance	Re-Imagine
	High Priority Items	Moderate Priority Items
	6 Outdoor Fitness	17 Public Art
	Moderate Priority Items	
	19 Technology in Parks	
Estimated Budget Range: Not Applicable	Estimated Budget Range: \$100,000	Estimated Budget Range: \$40,000

# Ash Woods Park

Classification: Neighborhood Park Acres: 10.7 Address: 10301 JFK Blvd Last Update: 2016 (pedestrian bridge added)

Purpose of the Park:

This park provides neighborhood recreation and joint use activities with Mooneyham Elementary School (FISD).



CIP Summary						
	Master Plan	DD / CD	Restore	Enhance	Re-Imagine	Review
	No	No	$\checkmark$	$\checkmark$	$\checkmark$	NA

Restore	Enhance	Re-Imagine
High Priority Items	High Priority Items	High Priority Items
4 Lighting in Parks	6 Outdoor Fitness	10 Wayfinding / Signage
12 Practice Fields	7 Shade Structures	Moderate Priority Items
	9 Pavilions	15 Learning Station
	Moderate Priority Items	17 Public Art
	19 Technology in Parks	
Estimated Budget Range: \$200,000	Estimated Budget Range: \$300,000	Estimated Budget Range: \$100,000

# **Aviator Park**

Classification: Neighborhood Park Acres: 10 Address: 1201 Monticello Dr Last Update: 2008 (constructed)

Purpose of the Park: This park provides neighborhood recreation.



CIP Summary						
	Master Plan	DD / CD	Restore	Enhance	<b>Re-Imagine</b>	Review
	No	No	$\checkmark$	$\checkmark$	$\checkmark$	NA

Summary of Priorities		
Restore	Enhance	Re-Imagine
High Priority Items	High Priority Items	Moderate Priority Items
4 Lighting in Parks	6 Outdoor Fitness	17 Public Art
12 Practice Fields	7 Shade Structures Moderate Priority Items	
	19 Technology in Parks	
Estimated Budget Range: \$200,000	Estimated Budget Range: \$130,000	Estimated Budget Range: \$40,000

# **Carey Cox Memorial Park**

Classification: Neighborhood Park Acres: 10 Address: 1611 N Stonebridge Dr

Last Update: 2010

### Purpose of the Park:

This park provides neighborhood recreation, joint use activities with Wilmeth Elementary School (MISD), and serves as the location of the Parks & Recreation Administration Offices.



CIP Summary						
	Master Plan	DD / CD	Restore	Enhance	Re-Imagine	Review
	No	No	$\checkmark$	$\checkmark$	$\checkmark$	NA

Restore	Enhance	Re-Imagine
High Priority Items	High Priority Items	High Priority Items
4 Lighting in Parks	6 Outdoor Fitness	10 Wayfinding / Signage
12 Practice Fields	7 Shade Structures	Moderate Priority Items
	Moderate Priority Items	17 Public Art
	19 Technology in Parks	
Estimated Budget Range: \$200,000	Estimated Budget Range: \$130,000	Estimated Budget Range: \$70,000

# **Cottonwood Park**

Classification: Neighborhood Park Acres: 3.2 Address: 212 McMakin St Last Update: 2021 (complete renovation)

Purpose of the Park: This park provides neighborhood recreation



CIP Summary						
	Master Plan	DD / CD	Restore	Enhance	<b>Re-Imagine</b>	Review
	Yes	Yes		$\checkmark$		NA

Summary of Priorities		
Restore	Enhance	Re-Imagine
	Moderate Priority Items	
	19 Technology in Parks	
Estimated Budget Range:	Estimated Budget Range: \$50,000	Estimated Budget Range:

# Dr. Charles McKissick Park

Classification: Neighborhood Park

Acres: 7

Address: 2702 Taylor-Burk Dr

Last Update: 2020 (new playground, shade & pavilion)

### Purpose of the Park:

This park provides neighborhood recreation and joint use activities with Vega Elementary School (MISD).



CIP	Summary						
	Master Plan	DD / CD	Restore	Enhance	<b>Re-Imagine</b>	Review	
	No	No	$\checkmark$	$\checkmark$	$\checkmark$	NA	

Restore	Enhance	Re-Imagine
ligh Priority Items	High Priority Items	High Priority Items
Lighting in Parks	6 Outdoor Fitness	10 Wayfinding / Signage
	7 Shade Structures	Moderate Priority Items
	Moderate Priority Items	17 Public Art
	19 Technology in Parks	
Estimated Budget Range: \$100,000	Estimated Budget Range: \$130,000	Estimated Budget Range: \$70,000

# Dr. Mack Hill Park

Classification: Neighborhood Park Acres: 16.9 Address: 1849 Reagan Dr Last Update: 2016 (constructed)

Purpose of the Park:

This park provides neighborhood recreation and joint use activities with Sontag Elementary School (FISD).



CIP Summary						
	Master Plan	DD / CD	Restore	Enhance	Re-Imagine	Review
	No	No		$\checkmark$	$\checkmark$	NA

Summary of Priorities		
Restore	Enhance	Re-Imagine
	High Priority Items	High Priority Items
	6 Outdoor Fitness	10 Wayfinding / Signage
	Moderate Priority Items	
	19 Technology in Parks	
Estimated Budget Range:	Estimated Budget Range: \$80,000	Estimated Budget Range: \$30,000
Estimated Budget Range:	Estimated Budget Range: \$80,000	Estimated Budget Range: \$30,000

# E.A. Randles Park

Classification: Neighborhood Park Acres: 30 Address: 5400 Cedar Elm Dr Last Update: 2000 (constructed)

Purpose of the Park:

This park provides neighborhood recreation and joint use activities with Johnson Elementary School (MISD).



CIP Summary						
	Master Plan	DD / CD	Restore	Enhance	<b>Re-Imagine</b>	Review
	Yes	No	$\checkmark$	$\checkmark$	$\checkmark$	NA

Summary of Priorities		
Restore	Enhance	Re-Imagine
High Priority Items	High Priority Items	High Priority Items
<ul><li>4 Lighting in Parks</li><li>12 Practice Fields</li></ul>	<ul> <li>5 Restroom / Concession</li> <li>6 Outdoor Fitness</li> <li>7 Shade Structures</li> <li>9 Pavilions</li> <li>Moderate Priority Items</li> <li>19 Technology in Parks</li> </ul>	10 Wayfinding / Signage
Estimated Budget Range: \$200,000	Estimated Budget Range: \$650,000	Estimated Budget Range: \$30,000

### Falcon Creek Park

Classification: Neighborhood Park Acres: 11.6 Address: 301 Peregrine Dr Last Update: 1998 (constructed)

#### Purpose of the Park:

This park provides neighborhood recreation and joint use activities with Eddins Elementary School (MISD).



CIP Summary						
	Master Plan	DD / CD	Restore	Enhance	<b>Re-Imagine</b>	Review
	Yes	Yes	$\checkmark$	$\checkmark$	$\checkmark$	NA

Restore	Enhance	Re-Imagine
ligh Priority Items	High Priority Items	High Priority Items
Trails	6 Outdoor Fitness	10 Wayfinding / Signage
4 Lighting in Parks	7 Shade Structures	Moderate Priority Items
Moderate Priority Items	Moderate Priority Items	17 Public Art
4 Playgrounds	19 Technology in Parks	
Estimated Budget Range: \$600,000	Estimated Budget Range: \$130,000	Estimated Budget Range: \$70,000

# **Fitzhugh Park**

Classification: Neighborhood Park Acres: 1.2 Address: 700 Fitzhugh St Last Update: 2019 (new playground, basketball court and pavilion)

Purpose of the Park: This park provides neighborhood recreation.



CIP Summary						
	Master Plan	DD / CD	Restore	Enhance	Re-Imagine	Review
	No	No	$\checkmark$	$\checkmark$	$\checkmark$	NA

Summary of Priorities		
Restore	Enhance	Re-Imagine
High Priority Items	Moderate Priority Items	High Priority Items
4 Lighting in Parks	19 Technology in Parks	10 Wayfinding / Signage
Estimated Budget Range: \$100,000	Estimated Budget Range: \$50,000	Estimated Budget Range: \$30,000

# George Webb Park

Classification: Neighborhood Park Acres: 11.38 Address: 10450 Mill Bend Dr Last Update: 2019 (constructed)

Purpose of the Park:

This park provides neighborhood recreation and joint use activities with Scott Elementary School (FISD).



CIP Summary						
	Master Plan	DD / CD	Restore	Enhance	Re-Imagine	Review
	No	No	$\checkmark$	$\checkmark$		NA

Summary of Priorities		
Restore	Enhance	Re-Imagine
High Priority Items	Moderate Priority Items	
4 Lighting in Parks	<sup>19</sup> Technology in Parks	
Estimated Budget Range: \$100,000	Estimated Budget Range: \$50,000	Estimated Budget Range:

# Hill Top Park

Classification: Neighborhood Park Acres: 10.2 Address: 1850 Winding Brook Dr Last Update: 2020 (new playground with shade and pavilion renovation)

#### Purpose of the Park:

This park provides neighborhood recreation and joint use activities with Walker Elementary School (MISD).



CIP Summary						
	Master Plan	DD / CD	Restore	Enhance	<b>Re-Imagine</b>	Review
	No	No	$\checkmark$	$\checkmark$	$\checkmark$	NA

Restore	Enhance	Re-Imagine
High Priority Items	High Priority Items	High Priority Items
1 Trails	6 Outdoor Fitness	10 Wayfinding / Signage
4 Lighting in Parks	7 Shade Structures	Moderate Priority Items
Moderate Priority Items	9 Pavilions	15 Learning Station
4 Playgrounds	Moderate Priority Items	
	19 Technology in Parks	
Estimated Budget Range: \$600,000	Estimated Budget Range: \$330,000	Estimated Budget Range: \$50,000

# **Horizon Park**

Classification: Neighborhood Park Acres: 6 Address: 401 Flatrock Dr Last Update: 2010 (added amphiteather)

<u>Purpose of the Park:</u> This park provides neighborhood recreation and joint use activities with Minshew Elementary School (MISD).



CIP Summary						
	Master Plan	DD / CD	Restore	Enhance	<b>Re-Imagine</b>	Review
	No	No	$\checkmark$	$\checkmark$	$\checkmark$	NA

Summary of Priorities		
Restore	Enhance	Re-Imagine
High Priority Items	High Priority Items	Moderate Priority Items
<ul><li>4 Lighting in Parks</li><li>14 Playgrounds</li></ul>	<ol> <li>Trails</li> <li>Outdoor Fitness</li> <li>Shade Structures</li> <li>Pavilions</li> <li>Moderate Priority Items</li> <li>Technology in Parks</li> </ol>	15 Learning Station
Estimated Budget Range: \$450,000	Estimated Budget Range: \$600,000	Estimated Budget Range: \$15,000

# **Inspiration Park**

Classification: Neighborhood Park Acres: 10 Address: 4212 Shawnee Dr Last Update: 2008 (constructed)

Purpose of the Park:

This park provides neighborhood recreation and joint use activities with Press Elementary School (MISD).



CIP Summary							
	Master Plan	DD / CD	Restore	Enhance	<b>Re-Imagine</b>	Review	
	No	No	$\checkmark$	$\checkmark$	$\checkmark$	NA	

Restore	Enhance	Re-Imagine	
ligh Priority Items	High Priority Items	High Priority Items	
Lighting in Parks	9 Pavilions	10 Wayfinding / Signage	
	Moderate Priority Items	Moderate Priority Items	
	19 Technology in Parks	17 Public Art	
Estimated Budget Range: \$100,000	Estimated Budget Range: \$250,000	Estimated Budget Range: \$70,000	

# **Jim Ledbetter Park**

Classification: Neighborhood Park Acres: 10 Address: 3212 Bluewood Dr Last Update: 2009 (constructed)

Purpose of the Park:

This park provides neighborhood recreation and joint use activities with Baker Elementary School (PISD).



CIP Summary						
	Master Plan	DD / CD	Restore	Enhance	<b>Re-Imagine</b>	Review
	No	No	$\checkmark$	$\checkmark$	$\checkmark$	NA

Restore	Enhance	Re-Imagine
High Priority Items	High Priority Items	High Priority Items
4 Lighting in Parks	1 Trails	10 Wayfinding / Signage
	6 Outdoor Fitness	Moderate Priority Items
	Moderate Priority Items	15 Learning Stations
	16 Dog Parks	17 Public Art
	19 Technology in Parks	
Estimated Budget Range: \$100,000	Estimated Budget Range: \$650,000	Estimated Budget Range: \$85,000

# John M. Whisenant Park

Classification: Neighborhood Park

Acres: 9.9

Address: 3701 Hudson Crossing Last Update: 2009 (constructed)

Purpose of the Park:

This park provides neighborhood recreation and joint use activities with Elliott Elementary School (FISD).



CIP Summary						
	Master Plan	DD / CD	Restore	Enhance	Re-Imagine	Review
	No	No	$\checkmark$	$\checkmark$	$\checkmark$	NA

Summary of Priorities			
Restore	Enhance	Re-Imagine	
High Priority Items	High Priority Items	High Priority Items	
4 Lighting in Parks	7 Shade Structures	10 Wayfinding / Signage	
	9 Pavilions	Moderate Priority Items	
	Moderate Priority Items	17 Public Art	
	19 Technology in Parks		
Estimated Budget Range: \$100,000	Estimated Budget Range: \$300,000	Estimated Budget Range: \$70,000	

# Mary Will Craig Park

Classification: Neighborhood Park Acres: 10 Address: 2701 Bois D'Arc Rd Last Update: 2022 (complete renovation)

### Purpose of the Park:

This park provides neighborhood recreation and joint use activities with Slaughter Elementary School (MISD).



CIP Summary						
	Master Plan	DD / CD	Restore	Enhance	Re-Imagine	Review
	Yes	Yes	$\checkmark$	$\checkmark$	$\checkmark$	NA

Summary of Priorities				
Restore	Enhance	Re-Imagine		
		Moderate Priority Items		
		15 Learning Station		
		17 Public Art		
Estimated Budget Range:	Estimated Budget Range:	Estimated Budget Range: \$60,000		

# **Murphy Park**

Classification: Neighborhood Park Acres: 1 Address: 1601 W Josephine St Last Update: 2022 (complete renovation)

Purpose of the Park: This park provides neighborhood recreation.



CIP Summary						
	Master Plan	DD / CD	Restore	Enhance	Re-Imagine	Review
	Yes	Yes	$\checkmark$	$\checkmark$		NA

Summary of Priorities		
Restore	Enhance	Re-Imagine
	Moderate Priority Items	
	19 Technology in Parks	
Estimated Budget Range:	Estimated Budget Range: \$500,000	Estimated Budget Range:

### **Prestwyck Park**

Classification: Neighborhood Park Acres: 10 Address: Prestwick Hollow Dr Last Update: 2021 (constructed)

Purpose of the Park:

This park provides neighborhood recreation and joint use activities with Hughes Elementary School (PISD).



CIP Summary							
	Master Plan	DD / CD	Restore	Enhance	Re-Imagine	Review	
	Yes	Yes	$\checkmark$	$\checkmark$	$\checkmark$	NA	

Summary of Priorities	Summary of Priorities					
Restore	Enhance	Re-Imagine				
		High Priority Items				
		10 Wayfinding / Signage				
		Moderate Priority Items				
		17 Public Art				
		Estimated Budget Range: \$85,000				

# **Robinson Ridge**

Classification: Neighborhood Park Acres: 15 Address: 3900 Muscadine Dr

Purpose of the Park:

This park provides neighborhood recreation and passive activities.



CIP Summary						
	Master Plan	DD / CD	Restore	Enhance	<b>Re-Imagine</b>	Review
	No	No	$\checkmark$	$\checkmark$	$\checkmark$	NA

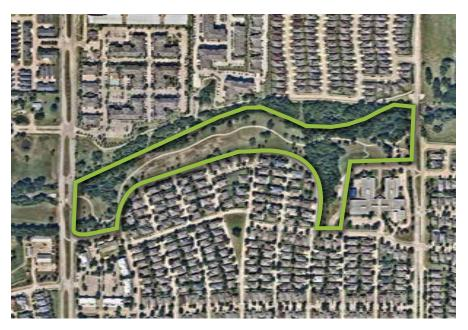
Restore	Enhance	Re-Imagine
High Priority Items	High Priority Items	High Priority Items
<ul><li>4 Lighting in Parks</li><li>14 Playgrounds</li></ul>	<ol> <li>Trails</li> <li>Outdoor Fitness</li> <li>Shade Structures</li> <li>Pavilions</li> <li>Moderate Priority Items</li> <li>Technology in Parks</li> </ol>	10 Wayfinding / Signage
Estimated Budget Range: \$450,000	Estimated Budget Range: \$600,000	Estimated Budget Range: \$15,000

# **Rowlett Creek Park**

Classification: Neighborhood Park Acres: 20.7 Address: 4200 Big Fork Trail Last Update: 2009 (constructed)

#### Purpose of the Park:

This park provides neighborhood recreation and joint use activities with Ogle Elementary School (FISD).



CIP Summary						
	Master Plan	DD / CD	Restore	Enhance	<b>Re-Imagine</b>	Review
	No	No	$\checkmark$	$\checkmark$	$\checkmark$	NA

Restore	Enhance	Re-Imagine
ligh Priority Items	High Priority Items	High Priority Items
<sup>4</sup> Lighting in Parks	6 Outdoor Fitness	10 Wayfinding / Signage
	7 Shade Structures	Moderate Priority Items
	9 Pavilions	15 Learning Station
	Moderate Priority Items	17 Public Art
	19 Technology in Parks	
Estimated Budget Range: \$100,000	Estimated Budget Range: \$350,000	Estimated Budget Range: \$75,000

# **Serenity Park**

Classification: Neighborhood Park Acres: 16.8 Address: 6701 Bershire Rd Last Update: 2004 (constructed)

Purpose of the Park:

This park provides neighborhood recreation and joint use activities with Wolford Elementary School (MISD).



CIP Summary						
	Master Plan	DD / CD	Restore	Enhance	<b>Re-Imagine</b>	Review
	No	No	$\checkmark$	$\checkmark$	$\checkmark$	NA

Restore	Enhance	Re-Imagine
High Priority Items	High Priority Items	High Priority Items
4 Lighting in Parks	6 Outdoor Fitness	10 Wayfinding / Signage
Moderate Priority Items	9 Pavilions	Moderate Priority Items
14 Playgrounds	Moderate Priority Items	15 Learning Station
18 Fishing Piers	19 Technology in Parks	17 Public Art
Estimated Budget Range: \$650,000	Estimated Budget Range: \$300,000	Estimated Budget Range: \$75,000

### Tom Allen, Jr. Park

Classification: Neighborhood Park Acres: 6 Address: 3301 Bahnman Last Update: 2013 (added lighting)

Purpose of the Park: This park provides neighborhood recreation.



CIP Summary							
	Master Plan	DD / CD	Restore	Enhance	<b>Re-Imagine</b>	Review	
	No	No	$\checkmark$	$\checkmark$	$\checkmark$	NA	

Restore	Enhance	Re-Imagine
gh Priority Items	High Priority Items	High Priority Items
Lighting in Parks	6 Outdoor Fitness	10 Wayfinding / Signage
	Moderate Priority Items	Moderate Priority Items
	19 Technology in Parks	17 Public Art
Estimated Budget Range: \$100,000	Estimated Budget Range: \$80,000	Estimated Budget Range: \$75,000

# Valley Creek Park

Classification: Neighborhood Park Acres: 5

Address: 2750 Valley Creek Trail Last Update: 2021 (new site furnishings); 2020 (pavilion renovation); 2015 (new playground)

### Purpose of the Park:

This park provides neighborhood recreation and joint use activities with Valley Creek Elementary School (MISD).



CIP Summary						
	Master Plan	DD / CD	Restore	Enhance	<b>Re-Imagine</b>	Review
	No	No	$\checkmark$	$\checkmark$	$\checkmark$	NA

Summary of Priorities		
Restore	Enhance	Re-Imagine
High Priority Items	High Priority Items	High Priority Items
4 Lighting in Parks	<ol> <li>Trails</li> <li>Pavilions</li> <li>Moderate Priority Items</li> </ol>	10 Wayfinding / Signage
Estimated Budget Range: \$100,000	<ul><li>19 Technology in Parks</li><li>Estimated Budget Range: \$400,000</li></ul>	Estimated Budget Range: \$30,000

#### MCKINNEY PARKS MASTER PLAN | 137

# W.B. Finney Park

Classification: Neighborhood Park Acres: 13.3 Address: 6350 Glen Oaks Dr Last Update: 1994 (constructed)

<u>Purpose of the Park:</u> This park provides neighborhood recreation and joint use activities with Glen Oaks Elementary School (MISD).



CIP Summary						
	Master Plan	DD / CD	Restore	Enhance	Re-Imagine	Review
	Yes	No	$\checkmark$	$\checkmark$	$\checkmark$	NA

Restore	Enhance	Re-Imagine
ligh Priority Items	High Priority Items	High Priority Items
Lighting in Parks	1 Trails	10 Wayfinding / Signage
Pavilions	7 Shade Structures	
	Moderate Priority Items	
	19 Technology in Parks	
Estimated Budget Range: \$300,000	Estimated Budget Range: \$300,000	Estimated Budget Range: \$30,000

### Wattley Park

Classification: Neighborhood Park Acres: 9 Address: 912 Charleston St Last Update: 2023 (complete renovation)

Purpose of the Park: This park provides neighborhood recreation.



CIP Summary						
	Master Plan	DD / CD	Restore	Enhance	<b>Re-Imagine</b>	Review
	Yes	No	$\checkmark$	$\checkmark$	$\checkmark$	NA

Restore	Enhance	Re-Imagine
High Priority Items	High Priority Items	High Priority Items
4 Lighting in Parks	1 Trails	10 Wayfinding / Signage
12 Practice Fields	7 Shade Structures	Moderate Priority Items
Moderate Priority Items	9 Pavilions	17 Public Art
14 Playgrounds	Moderate Priority Items	
	19 Technology in Parks	
Estimated Budget Range: \$550,000	Estimated Budget Range: \$500,000	Estimated Budget Range: \$70,000

# Winniford Park

Classification: Neighborhood Park Acres: 6.98 Address: 4900 Highlands Dr Last Update: 2018 (new playground)

Purpose of the Park: This park provides neighborhood recreation.



CIP Summary						
	Master Plan	DD / CD	Restore	Enhance	<b>Re-Imagine</b>	Review
	Yes	No	$\checkmark$	$\checkmark$	$\checkmark$	NA

Summary of Priorities		
Restore	Enhance	Re-Imagine
High Priority Items	High Priority Items	High Priority Items
4 Lighting in Parks	6 Outdoor Fitness	10 Wayfinding / Signage
12 Practice Fields	9 Pavilions	Moderate Priority Items
	Moderate Priority Items	15 Learning Station
	19 Technology in Parks	17 Public Art
Estimated Budget Range: \$200,000	Estimated Budget Range: \$280,000	Estimated Budget Range: \$75,000

### Al Ruschhaupt Soccer Complex

Classification: Community Park Acres: 96 Address: 1986 Park View Ave

Last Update: 2021 (new restrooms, pavilion, patio, sports lighting, parking lot lighting)

### Purpose of the Park:

This park serves to provide community wide recreation, sports and athletic opportunities.



CIP Summary						
	Master Plan	DD / CD	Restore	Enhance	Re-Imagine	Review
	Yes	Yes	$\checkmark$	$\checkmark$	$\checkmark$	NA

Summary of Priorities		
Restore	Enhance	Re-Imagine
High Priority Items	High Priority Items	High Priority Items
4 Lighting in Parks	<ol> <li>Trails</li> <li>Restroom / Concession</li> <li>Shade Structures</li> <li>Soccer Fields</li> <li>Moderate Priority Items</li> <li>Technology in Parks</li> </ol>	<ul> <li>10 Wayfinding / Signage</li> <li>Moderate Priority Items</li> <li>17 Public Art</li> </ul>
Estimated Budget Range: \$100,000	Estimated Budget Range: \$2,000,000	Estimated Budget Range: \$70,000

### Alex Clark Memorial Disc Golf Course

Classification: Community Park Acres: 18 Address: 1986 Park View Ave Last Update: 2020 (new baskets)

Purpose of the Park: This park serves to provide the community an 18 basket disc golf course.



<b>CIP Sum</b>	nmary					
	Master Plan	DD / CD	Restore	Enhance	Re-Imagine	Review
	No	No		$\checkmark$	$\checkmark$	NA

Summary of Priorities		
Restore	Enhance	Re-Imagine
	High Priority Items	High Priority Items
	7 Shade Structures	10 Wayfinding / Signage
	Moderate Priority Items	Moderate Priority Items
	19 Technology in Parks	17 Public Art
Estimated Budget Range:	Estimated Budget Range: \$100,000	Estimated Budget Range: \$70,000
Lainnalea boager kange.	Lsiii nalea boager kange. \$100,000	

### **Bonnie Wenk Park**

Classification: Community Park Acres: 216 Address: 2996 Virginia Pkwy Last Update: 2013 (phase 1) 2019 (phase 2)

#### Purpose of the Park:

This park serves to provide community wide recreation, sports and athletic opportunities.



CIP Summary						
	Master Plan	DD / CD	Restore	Enhance	Re-Imagine	Review
	Yes	No	$\checkmark$	$\checkmark$	$\checkmark$	NA

Restore	Enhance	Re-Imagine
High Priority Items	High Priority Items	High Priority Items
4 Lighting in Parks	<ol> <li>Trails</li> <li>Shade Structures</li> <li>Moderate Priority Items</li> </ol>	<ul> <li>8 Special Events</li> <li>10 Wayfinding / Signage</li> <li>Moderate Priority Items</li> </ul>
	<ul><li>16 Dog Park</li><li>18 Fishing Piers</li><li>19 Technology in Parks</li></ul>	17 Public Art
Estimated Budget Range: \$100,000	Estimated Budget Range: \$1,000,000	Estimated Budget Range: \$100,000

# **Erwin Park**

Classification: Community Park Acres: 212 Address: 4300 CR 1006

Last Update: 2021 (new site furnishings, restrooms, pavilion, camp sites, picnic shelters)

### Purpose of the Park:

This community park serves to provide recreation, camping, nature activities, trails and dirt bike paths.



CIP Summary									
	Master Plan	DD / CD	Restore	Enhance	Re-Imagine	Review			
	Yes	No	$\checkmark$	$\checkmark$	$\checkmark$	NA			

Summary of Priorities								
	Restore	Enhance		Re-Imagine				
Hi	gh Priority Items	High Priority Items	High Priority Items					
4	Lighting in Parks	9 Pavilions	8	Special Events				
5	Restroom / Concession	11 Nature Preserve	10	Wayfinding / Signage				
		Moderate Priority Items		Moderate Priority Items				
		18 Fishing Piers	15	Learning Station				
		19 Technology in Parks	17	Public Art				
	Estimated Budget Range: \$1,000,000	Estimated Budget Range: \$4,00,000		Estimated Budget Range: \$500,000				

# Finch Park

Classification: Community Park Acres: 32.4 Address: 301 W Standifer St Last Update: 2021 (trails, tennis & pickleball) 2022 (splashpad, pavilion & playground)

## Purpose of the Park:



<b>CIP Summ</b>	nary					
	Master Plan	DD / CD	Restore	Enhance	Re-Imagine	Review
	Yes	Yes	$\checkmark$	$\checkmark$	$\checkmark$	NA

Restore	Enhance	Re-Imagine	
High Priority Items	High Priority Items	High Priority Items	
4 Lighting in Parks	6 Outdoor Fitness	8 Special Events	
	Moderate Priority Items	10 Wayfinding / Signage	
	19 Technology in Parks		
Estimated Budget Range: \$200,000	Estimated Budget Range: \$100,000	Estimated Budget Range: \$200,000	

# Gabe Nesbitt Community Park

Classification: Community Park Acres: 160 Address: 7001 W Eldorado Pkwy Last Update: 2021 (baseball/ softball, playground upgrade); 2022 (indoor tennis)

## Purpose of the Park:



<b>CIP Sum</b>	nmary					
	Master Plan	DD / CD	Restore	Enhance	Re-Imagine	Review
	Yes	Yes	$\checkmark$	$\checkmark$	$\checkmark$	NA

Summary of Priorities		
Restore	Enhance	Re-Imagine
<ul> <li>High Priority Items</li> <li>Lighting in Parks</li> <li>Restroom / Concession</li> <li>Shade Structures</li> <li>Practice Fields</li> </ul>	High Priority Items1Trails3Multi-Use Fields6Outdoor Fitness9Pavilions1Expand Recreation CenterModerate Priority Items14Playgrounds19Technology in Parks	High Priority Items8Special Events10Wayfinding / SignageModerate Priority Items17Public Art
Estimated Budget Range: \$750,000	Estimated Budget Range: \$15,000,000	Estimated Budget Range: \$250,000

# Old Settler's Park

Classification: Community Park Acres: 29 Address: 1201 East Louisiana St Last Update: 2021 (facility renovation; playground, pavilion, sport court renovation)

## Purpose of the Park:



<b>CIP Sum</b>	nmary					
	Master Plan	DD / CD	Restore	Enhance	Re-Imagine	Review
	Yes	Yes	$\checkmark$	$\checkmark$	$\checkmark$	NA

Summary of Priorities		
Restore	Enhance	Re-Imagine
High Priority Items	High Priority Items	High Priority Items
4 Lighting in Parks	<ol> <li>Trails</li> <li>Shade Structures</li> </ol>	<ul><li>8 Special Events</li><li>10 Wayfinding / Signage</li></ul>
	9 Pavilions	Moderate Priority Items
	1 Expand Recreation Center	17 Public Art
	Moderate Priority Items	
	14 Playgrounds	
	19 Technology in Parks	
Estimated Budget Range: \$100,000	Estimated Budget Range: \$12,000,000	Estimated Budget Range: \$250,000

## Towne Lake Park

Classification: Community Park Acres: 229.7 Address: 1405 Wilson Creek Pkwy Last Update: 2018 (playground renovation) 2021 (master plan)

## Purpose of the Park:



CIP Summary						
	Master Plan	DD / CD	Restore	Enhance	<b>Re-Imagine</b>	Review
	Yes	No	$\checkmark$	$\checkmark$	$\checkmark$	NA

Restore	Enhance	Re-Imagine
<ul> <li>High Priority Items</li> <li>Lighting in Parks</li> <li>Restroom / Concession</li> <li>Moderate Priority Items</li> </ul>	<ul> <li>High Priority Items</li> <li>1 Trails</li> <li>6 Outdoor Fitness</li> <li>9 Pavilions</li> </ul>	High Priority Items8Special Events10Wayfinding / SignageModerate Priority Items
<ul><li>18 Fishing Piers</li><li>21 Softball Fields</li></ul>	Moderate Priority Items14Playgrounds19Technology in Parks	<ul> <li>15 Learning Stations</li> <li>17 Public Art</li> </ul>
Estimated Budget Range: \$2,000,000	Estimated Budget Range: \$2,000,000	Estimated Budget Range: \$200,00

# **Central Park**

Classification: Special Use Park Acres: 0.5 Address: 105 Hunt St Last Update: 1997 (constructed)

Purpose of the Park: This special use park serves as a space for small gatherings in the downtown area.



CIP Summary						
	Master Plan	DD / CD	Restore	Enhance	Re-Imagine	Review
	No	No	$\checkmark$	$\checkmark$	$\checkmark$	NA

Restore	Enhance	Re-Imagine	
High Priority Items	High Priority Items	High Priority Items	
4 Lighting in Parks	2 Downtown Park	8 Special Events 10 Wayfinding / Sianage	
9 Pavilions	Moderate Priority Items		
	19 Technology in Parks	Moderate Priority Items	
		17 Public Art	
Estimated Budget Range: \$300,000	Estimated Budget Range: \$2,000,000	Estimated Budget Range: \$150,000	

# Crape Myrtle World Collection

Classification: Special Use Park Acres: 7.2 Address: 6452 Collin McKinney Pkwy Last Update: 2010 (constructed)

<u>Purpose of the Park:</u> This passive park serves as to feature multiple varities of crape myrtles.



CIP Summary						
	Master Plan	DD / CD	Restore	Enhance	Re-Imagine	Review
	No	No	$\checkmark$	$\checkmark$	$\checkmark$	NA

Restore	Enhance	Re-Imagine
ligh Priority Items	Moderate Priority Items	High Priority Items
Lighting in Parks	19 Technology in Parks	<ul><li>8 Special Events</li><li>10 Wayfinding / Signage</li></ul>

# Day Labor Plaza

Classification: Special Use Park Acres: 0.5 Address: 120 Wilcox St Last Update: 2005 (constructed)

Purpose of the Park: This park serves as a drop off / pick up location for day labor workers.



CIP Summary						
	Master Plan	DD / CD	Restore	Enhance	Re-Imagine	Review
	No	No				NA

Summary of Priorities	Summary of Priorities						
Restore	Enhance	Re-Imagine					
Estimated Budget Range:	Estimated Budget Range:	Estimated Budget Range:					

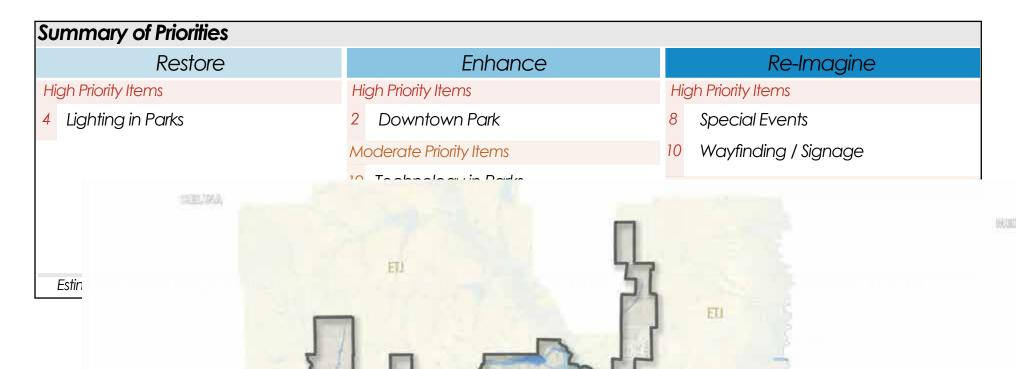
## Dr. Glenn Mitchell Memorial Park

Classification: Special Use Park Acres: 1 Address: 300 Louisiana St Last Update: 2004 (constructed)

Purpose of the Park: This special use park serves as a passive space for the historic downtown area.



CIP Summary						
	Master Plan	DD / CD	Restore	Enhance	<b>Re-Imagine</b>	Review
	No	No	$\checkmark$	$\checkmark$	$\checkmark$	NA



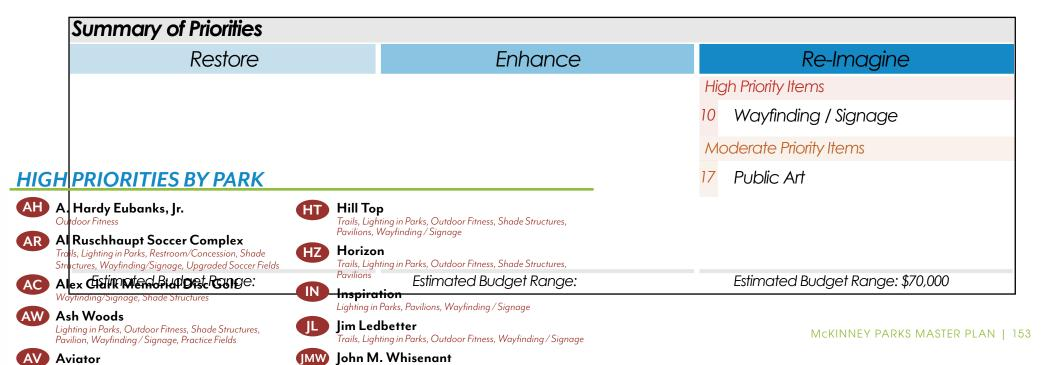
## **Dwayne Howell Meditation Garden**

Classification: Special Use Park Acres: 1 Address: 2001 S Central Expwy Last Update: 2007 (constructed)

<u>Purpose of the Park:</u> This special use park serves a natural respite for meditation and relaxation.



<b>CIP Sun</b>	CIP Summary						
	Master Plan	DD / CD	Restore	Enhance	<b>Re-Imagine</b>	Review	
	No	No			$\checkmark$	NA	



## Ezra Lee (Tinker) Memorial Park

Classification: Special Use Park Acres: 1.5 Address: 4301 W Eldorado Pkwy Last Update: 2001 (constructed)

Purpose of the Park: This park serves as a passive space for the neighborhood.



CIP Summary							
	Master Plan	DD / CD	Restore	Enhance	<b>Re-Imagine</b>	Review	
	No	No	$\checkmark$	$\checkmark$	$\checkmark$	NA	

Restore	Enhance	Re-Imagine
High Priority Items	Moderate Priority Items	High Priority Items
Lighting in Parks	19 Technology in Parks	10 Wayfinding / Sigane
		Moderate Priority Items
		17 Public Art
Estimated Budget Range: \$100,000	Estimated Budget Range: \$50,000	Estimated Budget Range: \$70,000

## McKinney Soccer Complex at Craig Ranch

Classification: Community Park Acres: 65 Address: 6375 Collin McKinney Pkwy Last Update: 2019 (park road added) 2022 renovation of 6 fields

## Purpose of the Park:



CIP Summary						
	Master Plan	DD / CD	Restore	Enhance	<b>Re-Imagine</b>	Review
	Yes	Yes	$\checkmark$	$\checkmark$	$\checkmark$	NA

Restore	Enhance	Re-Imagine
ligh Priority Items Lighting in Parks Restroom / Concession 3 Soccer	<ul> <li>High Priority Items</li> <li>1 Trails</li> <li>Moderate Priority Items</li> <li>14 Playgrounds</li> <li>18 Fishing Piers</li> <li>19 Technology in Parks</li> </ul>	<ul> <li>High Priority Items</li> <li>Wayfinding / Signage</li> <li>Moderate Priority Items</li> <li>Public Art</li> </ul>
Estimated Budget Range: \$2,000,000	Estimated Budget Range: \$1,000,000	Estimated Budget Range: \$70,000

# North Park

Classification: Community Park Acres: 15 Address: 1701 N McDonald St Last Update: 2022 (restroom renovation and landscape improvements)

### Purpose of the Park:



C	CIP Summary						
	Master Plan	DD / CD	Restore	Enhance	Re-Imagine	Review	
	Yes	No	$\checkmark$	$\checkmark$	$\checkmark$	NA	

Restore	Enhance	Re-Imagine	
<ul> <li>High Priority Items</li> <li>Multi-Use Fields</li> <li>Lighting in Parks</li> <li>Restroom / Concession</li> </ul>	<ul> <li>High Priority Items</li> <li>I Trails</li> <li>Shade Structures</li> <li>Pavilions</li> <li>Moderate Priority Items</li> <li>Playgrounds</li> </ul>	High Priority Items8Special Events10Wayfinding / SignageModerate Priority Items17Public Art20Waterpark	
Estimated Budget Range: \$1,500,000	<ul> <li>19 Technology in Parks</li> <li>21 Softball</li> <li>22 Baseball</li> <li>Estimated Budget Range: \$2,000,000</li> </ul>	Estimated Budget Range: \$4,000,000	

# Oak Hollow Golf Course

Classification: Golf Course Acres: 147 Address: 3005 N McDonald St Last Update: 2010 (clubhouse renovation)

## Purpose of the Park:

This park serves to as the city's 18-hole municipal golf course.



CIP Summary						
	Master Plan	DD / CD	Restore	Enhance	<b>Re-Imagine</b>	Review
	Yes	No	$\checkmark$		$\checkmark$	NA

Summary of Priorities						
Restore	Enhance	Re-Imagine				
High Priority Items		High Priority Items				
5 Restroom / Concession		10 Wayfinding / Signage				
Estimated Budget Range: \$500,000	Estimated Budget Range:	Estimated Budget Range: \$200,000				

## Veterans Memorial Park

Classification: Special Use Park Acres: 1.5 Address: 6053 Weiskopf Last Update: 2011 (constructed) 2018 (Gold Star Memorial added)

## Purpose of the Park:

This passive park serves to honor those from Collin County who have fallen.



<b>CIP</b> Sur	nmary					
Zone	Master Plan	DD / CD	Restore	Enhance	Re-Imagine	Review
x	No	No	$\checkmark$	$\checkmark$	$\checkmark$	NA

ummary of Priorities		
Restore	Enhance	Re-Imagine
High Priority Items	Moderate Priority Items	Moderate Priority Items
<sup>4</sup> Lighting in Parks	19 Technology in Parks	17 Public Art
Estimated Budget Range: \$100,000	Estimated Budget Range: \$50,000	Estimated Budget Range: \$40,000

# **Recreation Center at Towne Lake**

Classification: Recreation Facility Acres: 60 Address: 2001 S Central Expwy Last Update: 2021 (monument LED sign) 2022 (Planned Interior Renovation)

## Purpose of the Park:

This park provides community wide recreation, classes, fitness and camps.



<b>CIP Sum</b>	nmary					
	Master Plan	DD / CD	Restore	Enhance	Re-Imagine	Review
	No	No	$\checkmark$	$\checkmark$	$\checkmark$	NA

Restore	Enhance	Re-Imagine
High Priority Items	Moderate Priority Items	High Priority Items
4 Lighting in Parks	19 Technology in Parks	10 Wayfinding / Signage Moderate Priority Items
		17 Public Art
Estimated Budget Range: \$100,000	Estimated Budget Range: \$50,000	Estimated Budget Range: \$70,000

# Senior Recreation Center

Classification: Recreation Facility Acres: 28 Address: 1400 College St Last Update: 2021 (complete renovation)

Purpose of the Center: This recreation center provides community wide recreation, fitness classes for those 55 and up.



<b>CIP</b> Sum	mary					
	Master Plan	DD / CD	Restore	Enhance	Re-Imagine	Review
	No	No		$\checkmark$	$\checkmark$	NA

Summary of Priorities		
Restore	Enhance	Re-Imagine
	High Priority Items	High Priority Items
	2 Adult / Senior Center	10 Wayfinding / Signage
	6 Outdoor Fitness	Moderate Priority Items
	Moderate Priority Items	15 Learning Stations
	19 Technology in Parks	17 Public Art
	Estimated Budget Range: \$10,000,000	Estimated Budget Range: \$100,000

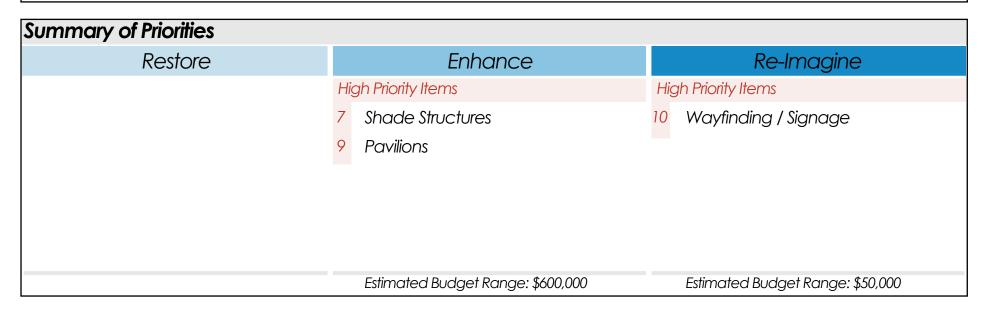
## Juanita Maxfield Aquatic Center

Classification: Recreation Facility Acres: 6 Address: 1701 N McDonald St Last Update: 2000

Purpose of the Aquatic Center: This aquatic center provides aquatic recreation and swim lessons for the neighborhood.



CIP Summary					
Master Plar	n DD/CD	Restore	Enhance	<b>Re-Imagine</b>	Review
Yes	No		$\checkmark$	$\checkmark$	NA



## **Gray Branch**

Classification: Open Space Acres: 219.25 Address: 1289 Gray Branch Rd

Purpose of the Park This park provides active and passive recreational uses.



<b>CIP Sum</b>	mary					
	Master Plan	DD / CD	Restore	Enhance	Re-Imagine	Review
	Yes	No		$\checkmark$	$\checkmark$	NA

Summary of Priorities				
Restore		Enhance		Re-Imagine
	Hi	gh Priority Items	Hi	gh Priority Items
	1	Trails	3	Multi-Use Fields
	4	Lighting in Parks	5	Restroom / Concession
	7	Shade Structures	10	Wayfinding / Signage
	9	Pavilions	13	Soccer Fields
		Estimated Budget Range: \$600,000		Estimated Budget Range: \$50,000

## HIGH PRIORITY ITEMS

		BUDGET RANGES	A. Hardy Eubanks, Jr.	Al ruschingupi soccel Complex Alex Clark Memorial Disc Galf		Aviator	Bonnie Wenk	Brinkman Iract Carev Cox Memorial	Central Park	Crape Myrtle World Collection	Day Labor Plaza	Dowell Property Dworvne Howell Meditoriton Gorden	Dr. Charles McKissick	Dr. Glenn Mitchell Memorial	Dr. Mack Hill	E. A. Randles Envin Dark	Ezra Lee (Tinker) Memorial		Finch Park	Fitzhugh	Gabe Nesbirt Community Park Georae Webb	Gray Branch	FUNDING SOURCES*
Dutdo	-		• • • • • • • • • • • • • • • • • • •		••••					 								•••••••••				••••••••••	
1	Trails	\$750,000 - \$1,500,00 per mile					•			 						•		•		•	•	•	
2	Downtown Park	Varies							•	 				•									
3	Multi-Use Fields	\$400,000 - \$500,000 each \$750,000 - \$1,000,000 (artificial turf)																			•	٠	
4	Lighting in Parks	\$5,000 - \$7,500 per pole pedestrian \$60,000 - \$80,000 per sports pole			•	•	•	•	•	•		•	•	٠		• •	•	•	•	• •	• •	٠	
5	Restroom / Concession	\$500,000 - \$600,000 range														• •					•	•	
6	Outdoor Fitness	\$5,000 - \$7,500 each \$40,000 - \$50,000 range (multiple)	•	· · · · · · · · · · · · · · · · · · ·	•	•		•				· · · · · · · · · · · · · · · · · · ·	٠		٠	•	* * * * * * * * * * * * * * * * * * *	•			•	* * * * * * * * * * * * * * * * * * *	-
7	Shade Structures	\$75,000 - \$150,000 range			• •	٠	•	•					٠			•		•			•	•	
8	Special Events	Varies					•		•	•				٠				••••••••	•	•	•		
9	Pavilions	\$300,000 - \$400,000 range			•				U							• •		•			•	•	
10	Wayfinding / Signage	\$800 - \$1,500 per sign		U	J 🔶		٠	٠	•	U		•	•	٠	٠	• •	•	•	٠	• •	•	٠	
11	Nature Preserve	Varies														•							
12	Practice Fields	\$250,000 range per field	**********		٠	٠		٠												•	•		
13	Soccer Fields	\$400,000 - \$500,000 each \$750,000 - \$1,000,000 (artificial turf)	l	J								*****				*	*	*********		******	******	•	
ndooi										 													
1	Expand Recreation Center	Varies																		•	•		
2	Adult / Senior Center	Varies																					

♦ - Recommended Location
 U - Updates or Replacements

HIG	SH PRIORITY ITEMS																									
		BUDGET RANGES	Hill Top	Horizon	Inspiration	Jim Ledbetter	John M. Whisenant	Johnson Bolin Property Licentic Maxfield Aguatic Center	Joanna maxilela Aquanc Center Mary Will Craig	McK. Soccer Complex at Craig Ranch	Murphy	-	Oak Hollow Golf Course Old Settler's Park	Prestwyck	Recreation Center at Towne Lake	Robinson Ridge	Kowren Creek Senior Recreation Center		Tom Allen, Jr.	Towne Lake	Valley Creek	W. B. Finney	Wattley	Winniford	Veterans Memorial Park Enture Parks / New Land	FUNDING SOURCES*
Outdo	or												·····													
1	Trails	\$750,000 - \$1,500,00 per mile	•	٠		٠			•	٠	•	•	•			•				٠	٠	٠	٠		•	
2	Downtown Park	Varies									*														•	
3	Multi-Use Fields	\$400,000 - \$500,000 each \$750,000 - \$1,000,000 (artificial turf)	*		**************************************		*	• • • • • • • • • • • • • • • • • • •			•	•	* * * * * * * * * * * * * * * * * * *	· · · · · · · · · · · · · · · · · · ·		* * * * * * * * * * * * * * * * * * *		*	0         0         0         0         0         0         0           0         0         0         0         0         0           0         0         0         0         0         0           0         0         0         0         0         0           0         0         0         0         0         0           0         0         0         0         0         0           0         0         0         0         0         0           0         0         0         0         0         0           0         0         0         0         0         0           0         0         0         0         0         0           0         0         0         0         0         0           0         0         0         0         0         0	**************************************		· · · · · · · · · · · · · · · · · · ·		*	•	
4	Lighting in Parks	\$5,000 - \$7,500 per pole pedestrian \$60,000 - \$80,000 per sports light	•		•	•	• •	•	•	U	•	•	•	•         •	•			•	•	•	•	•	•	<b>ا</b> (	U 🖣	
5	Restroom / Concession	\$500,000 - \$600,000 range	*				• • • • • • • • • • • • • • • • • • •	• • • • • • • • • • • • • • • • • • •	•	U		• •	•	• • • • • • • • • • • • • • • • • • •		* * * * * * * * * * * * * * * * * * *	******			٠		• • • • • • • • • • • • • • • • • • • •		• • • • • • • • • • • • • • • • • • •	•	
6	Outdoor Fitness	\$5,000 - \$7,500 each \$40,000 - \$50,000 range (multiple)	•			•	• • • • • • • • • • • • • • • • • • •		•		•		* * * * * * * * * * * * * * * * * * *			•	• •	•	•	•				•		
7	Shade Structures	\$75,000 - \$150,000 range	٠	٠		•	• •	• •	• •		•	•	٠			•						٠	٠	· · · · · · · · · · · · · · · · · · ·	•	
8	Special Events	Varies				*	*	4 4 4 4 4 4 4 4 4 4 4 4 4 4 4 4 4 4 4	* * * * * * * * * * * * * * * * * * *			•	•				*			٠				**************************************	•	
9	Pavilions	\$300,000 - \$400,000 range	٠	U	٠	•		• •	• •		•	•	٠			•		٠		٠	٠	U	٠	•	•	
10	Wayfinding / Signage	\$800 - \$1,500 per sign	٠		٠	•		• •		٠		• •	• •	٠	٠	•	• •	٠	٠	٠	٠	٠	٠	•	•	
11	Nature Preserve	Varies					*										*								•	
12	Practice Fields	\$250,000 range per field					*****		•														U	•	•	
13	Soccer Fields	\$400,000 - \$500,000 each \$750,000 - \$1,000,000 (artificial turf)			**************************************		* * * * * * * * * * * * * * * * * * *			U	* * * * * * * * * * * * * * * * * * *		*	0		**************************************				**************************************		• • • • • • • • • • • • • • • • • • •		**************************************	•	
ndoor	ſ																									
1	Expand Recreation Center	Varies											U													
2	Adult / Senior Center	Varies	*														U								•	

## **MODERATE PRIORITY ITEMS**

		BUDGET RANGES	A. Hardy Eubanks, Jr.	Al Ruschhaupt Soccer Complex	Alex Clark Memorial Disc Golf	Ash Woods	Aviator Bonnia Wank	bonnie wenk Brinkman Tract	Carey Cox Memorial	Central Park	Cottonwood	Crape Myrrie World Collection Day Labor Plaza		Dwayne Howell Meditation Garden	Dr. Glenn Mitchell Memorial	Dr. Mack Hill	E. A. Kandles Frwin Park	Ezra Lee (Tinker) Memorial		Finch Park	Fitzhugh Gabe Neshitt Community Park	George Webb	Gray Branch	FUNDING SOURCES*
Outdo	or Playgrounds	\$250,000 - \$500,000 range	• • • • • • • • • • • • • • • • • • • •			*****		*					· · · · · · · · · · · · · · · · · · ·				U						•	
15	Learning Stations	\$500 per sign				•					****													
16	Dog Park	\$750,000 - \$1,250,000 range					L	J			•••••												•	
17	Public Art	Varies	•	•	•	• •			٠	•				• •	•		• •	•	•	•	•		•	
18	Fishing Piers	\$400,000 range		•							•••••	•••••	******						•			•••••••		
19	Technology in Parks	Varies	•	•	•	• •			•	•	• •				•	• •		•	•	•	• •	•	•	
20	Waterpark	Varies																						
21	Softball Fields	\$750,000 - \$1,000,000 range																						
22	Baseball Fields	\$750,000 - \$1,000,000 range											••••••••										•	
Indoo	r																							
3	Indoor Athletic Center	Varies	• • • • • • • • • • • • • • • • • • •			*	*		*		*	*					* * * *	* * *		* * * *	*		•	
4	Nature & Event Center	Varies					*	*		Image: state         Image: state<	*****	*					*							
5	New Recreation Center	Varies	* *																				•	

Recommended Location
 U - Updates or Replacements

MCKINNEY PARKS MASTER PLAN | 165

MC	DERATE PRIORITY	ITEMS																									
		BUDGET RANGES	Hill Top	Horizon	Inspiration	Jim Ledberter	John M. Whisenant	Johnson Bolin Property Juanita Maxfield Aavatic Center	ll Craig	McK. Soccer Complex at Craig Ranch	Murphy	100	uak hollow Goir Course Old Settler's Park	Prestwyck	Recreation Center at Towne Lake	Robinson Ridge		Senior Recreation Center	Serenity Tom Allen Ir	Towne Lake	Valley Creek	W. B. Finney	Wattley	Winniford	Veterans Memorial Park	Future Parks / New Land	FUNDING SOURCES*
outdo	or				· · · · · · · · · · · · · · ·			· · · · · · · · · · · · · · · · ·																			
14	Playgrounds	\$250,000 - \$500,000 range	U	U					•	٠		•	٠			٠				•	•		٠			٠	
15	Learning Stations	\$500 per sign	•	٠	•	•			٠								•	• •		•	•		· · · · · · · · · · · · · · · · · · ·	٠		٠	
16	Dog Park	\$750,000 - \$1,250,000 range		4 9 9 9 9 9 9			4 9 9 9 9 9 9 9	*	* * *		6 6 6 8	4 9 9 9 9 9	*	6 0 0 0 0				4 9 9 9 9	* * * *	6 0 0 0 0 0 0	4 9 9 9	6 6 6 8	6 6 6 0 7 0 7 0 7 0 7 0 7 0 7 0 7 0 7			٠	
17	Public Art	Varies			• •	• •	•		٠			•	•	•	٠		• •	• l	J 🖣	• •	•		٠	٠	٠	٠	
18	Fishing Piers	\$400,000 range		• • • • • • • • • • • • • • • • • • •	• • • • • • • • • • • • • • • • • • •		*	· · · · · · · · · · · · · · · · · · ·		•			*	*			• • • • • • • • • • • • • • • • • • •	•	•	•		**************************************				٠	
19	Technology in Parks	Varies	•	•	• •	• •	• •	•	•	٠	٠	•	٠		٠	٠	• •	• •	• •	• •	•	•	٠	٠	٠	٠	
20	Waterpark	Varies										•		*						******						٠	
21	Softball Fields	\$750,000 - \$1,000,000 range		· · · · · · · · · · · · · · · · · · ·			*		U			U		*						U						٠	
22	Baseball Fields	\$750,000 - \$1,000,000 range										U								******						٠	
ndoo	r															••••••						******	•••••				
3	Indoor Athletic Center	Varies																				•					
4	Nature & Event Center	Varies					****															*				٠	
5	New Recreation Center	Varies																								٠	

Recommended Location
 U - Updates or Replacements

## **HIGH PRIORITY ITEMS BY PARK**

AH	A. Hardy Eubanks, Jr.
	Outdoor Fitness Stations
ΔR	Al Ruschhaupt Soccer Complex
	Trails, Lighting in Parks, Restroom/Concession, Shade Structures, Wayfinding/Signage, Upgraded Soccer Fields
۸С	Alex Clark Memorial Disc Golf
AC	Upgraded Wayfinding/Signage, Shade Structures
AW	Ash Woods
	Lighting in Parks, Outdoor Fitness, Shade Structures, Pavilion, Wayfinding/Signage, Practice Fields
AV	Aviator
	Lighting in Parks, Outdoor Fitness, Shade Structures, Practice Fields
BW	Bonnie Wenk
	Trails, Lighting in Parks, Shade Structures, Special Events, Wayfinding/Signage
CC	Carey Cox Memorial
	Lighting in Parks, Outdoor Fitness, Shade Structures, Wayfinding/Signage, Practice Fields
СР	Central Park
CF	Downtown Park, Lighting in Parks, Special Events, Upgraded Pavilions, Wayfinding/Signage
<b>O</b> 144	
CW	Cottonwood (2022 Renovation)
СМ	Crape Myrtle World Collection
	Lighting in Parks, Special Events, Upgraded Wayfinding/Signage
DL	Day Labor Plaza
DP	Dowell Property
	Trails
DH	Dwayne Howell Meditation Garden
	Wayfinding/Signage
DCM	Dr. Charles McKissick

Lighting in Parks, Outdoor Fitness, Shade Structures, Wayfinding/Signage

### DGM Dr. Glenn Mitchell Memorial

Downtown Park, Lighting in Parks, Special Events, Wayfinding/Signage

### DMH Dr. Mack Hill

Outdoor Fitness, Wayfinding/Signage

### EA E. A. Randles

Lighting in Parks, Restroom/Concession, Outdoor Fitness, Shade Structures, Pavilions, Wayfinding/Signage

### **EW** Erwin Park

Trails, Lighting in Parks, Restroom, Special Events, Pavilions, Wayfinding/Signage, Nature Preserve

#### EZ Ezra Lee (Tinker) Memorial

Lighting in Parks, Wayfinding/Signage

### FC Falcon Creek

Trails, Lighting in Parks, Outdoor Fitness, Shade Structures, Wayfinding/Signage

### FI Finch Park

Lighting in Parks, Outdoor Fitness, Special Events, Wayfinding/Signage

#### FZ Fitzhugh

Lighting in Parks, Wayfinding/Signage

#### **GN** Gabe Nesbitt Community Park

Expand Recreation Center, Trails, Multi-Use Fields, Lighting in Parks, Restroom/Concession, Outdoor Fitness, Shade Structures, Special Events, Pavilions, Wayfinding/Signage, Practice Fields

#### **GW** George Webb

Lighting in Parks

#### **GB** Gray Branch

Trails, Multi-Use Fields, Lighting in Parks, Restroom/Concession, Shade Structures, Pavilions, Wayfinding/Signage, Soccer Fields

#### HT Hill Top

Trails, Lighting in Parks, Outdoor Fitness, Shade Structures, Pavilions, Wayfinding/Signage

#### HZ Horizon

Trails, Lighting in Parks, Outdoor Fitness, Shade Structures, Upgraded Pavilions

#### **IN** Inspiration

Lighting in Parks, Pavilions, Wayfinding/Signage

### IL Jim Ledbetter

Trails, Lighting in Parks, Outdoor Fitness, Wayfinding/Signage

#### JMW John M. Whisenant

Lighting in Parks, Shade Structures, Pavilion, Wayfinding/Signage

#### JB Johnson Bolin Property

Lighting in Parks, Shade Structures, Pavilions, Wayfinding/Signage

#### JM Juanita Maxfield Aquatic Center

Shade Structures, Pavilions, Wayfinding/Signage

#### MW Mary Will Craig

Trails, Lighting in Parks, Outdoor Fitness, Shade Structures, Pavilions, Practice Fields

#### MS McKinney at Craig Ranch

Trails, Upgrade Lighting in Parks, Upgrade Restroom/Concession, Wayfinding/Signage, Upgrade Soccer Fields

#### **MU** Murphy

Trails, Lighting in Parks, Outdoor Fitness, Pavilions

#### **NP** North Park

Trails, Multi-Use Fields, Lighting in Parks, Upgrade Restroom/Concession, Shade Structures, Special Events, Pavilions, Wayfinding/Signage

#### **OH** Oak Hollow Golf Course

Restroom / Concession, Wayfinding/Signage

#### **OS** Old Settler's Park

Expand Recreation Center, Trails, Lighting in Parks, Shade Structures, Pavilions, Wayfinding/Signage, Special Events

### PW Prestwyck

Trails, Lighting in Parks, Outdoor Fitnnes, Shade Structures, Pavilions, Wayfinding/Signage

#### **RC** Recreation Center at Towne Lake

Lighting in Parks, Wayfinding/Signage

#### **RR** Robinson Ridge

Trails, Lighting in Parks, Outdoor Fitness, Shade Structures, Pavilions, Wayfinding/Signage

#### **RW** Rowlett Creek

Lighting in Parks, Outdoor Fitness, Shade Structures, Pavilions, Wayfinding/Signage

#### SR Senior Recreation Center

Upgraded Adult / Senior Center, Outdoor Fitness, Wayfinding/Signage

#### **SE** Serenity

Lighting in Parks, Outdoor Fitness, Pavilions, Wayfinding/Signage

#### TA Tom Allen, Jr.

Lighting in Parks, Outdoor Fitness, Wayfinding/Signage

### TL Towne Lake

Trails, Lighting in Parks, Restroom/Concession, Outdoor Fitness, Special Events, Pavilions, Wayfinding/Signage

### VC Valley Creek

Trails, Lighting in Parks, Pavilions, Wayfinding/Signage

### WB W. B. Finney

Trails, Lighting in Parks, Shade Structures, Upgraded Pavilions, Wayfinding/Signage

#### WA Wattley

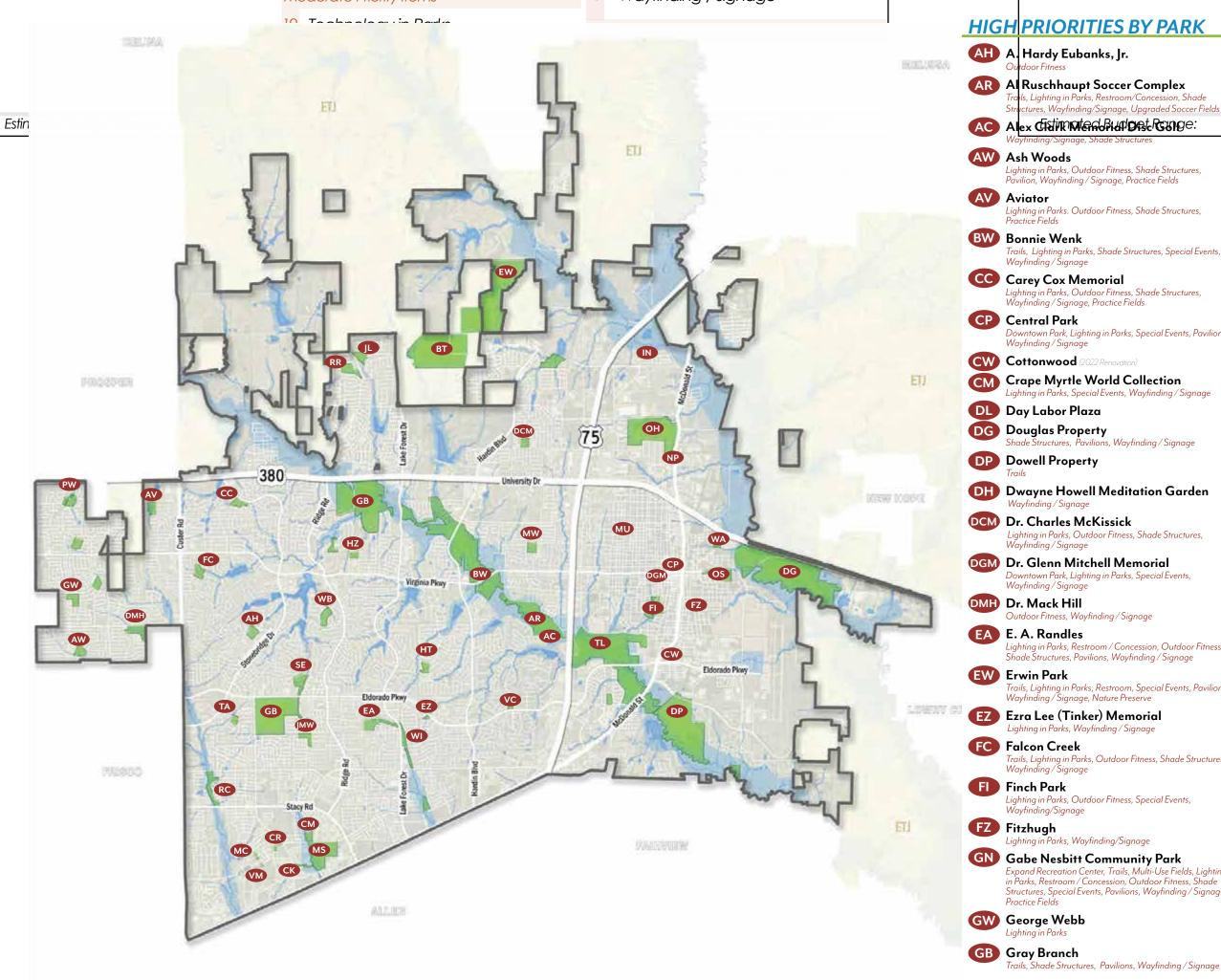
Trails, Lighting in Parks, Shade Structures, Pavilions, Wayfinding/Signage, Upgraded Practice Fields

### **WI** Winniford

Lighting in Parks, Outdoor Fitness, Pavilions, Wayfinding/Signage, Practice Fields

#### VM Veterans Memorial

Upgraded Lighting in Parks



HT	<b>Hill Top</b> Trails, Lighting in Parks, Outdoor Fitness, Shade Structures,
omplex	Pavilions, Wayfinding / Signage
ncession, Shade raded Soccer Fields	Horizon Trais, Lighting in Parks, Outdoor Fitness, Shade Structures,
Ronge:	Pavilions Estimated Budget Range:
	Lighting in Parks, Pavilions, Wayfinding / Signage
ade Structures, JL ice Fields	<b>Jim Ledbetter</b> Trails, Lighting in Parks, Outdoor Fitness, Wayfinding / Signage
ade Structures,	<b>John M. Whisenant</b> Lighting in Parks, Shade Structures, Pavilion, Wayfinding / Signage
	Juanita Maxfield Aquatic Center Shade Structures, Pavilions, Wayfinding / Signage
ures, Special Events,	Mary Will Craig ITrails, Lighting in Parks, Outdoor Fitness, Shade Structures, Pavilions, Practice Fields
MS	McKinney Soccer Complex at Craig Ranch Trails, Lighting in Parks, Restroom / Concession , Wayfinding /
ecial Events, Pavilions,	Signage, Soccer Fields Murphy Trails, Lighting in Parks, Outdoor Fitness, Pavilions
ection finding / Signage	North Park Trails, Multi-Use Fields, Lighting in Parks, Restroom / Concession, Shade Structures, Special Events, Pavilions, Wayfinding / Signage
OH	Oak Hollow Golf Course Restroom / Concession, Wayfinding / Signage
ng / Signage	<b>Old Settler's Park</b> Trails, Lighting in Parks, Shade Structures, Special Events, Pavilions, Wayfinding / Signage
on Garden PW	<b>Prestwyck</b> Trails, Lighting in Parks, Outdoor Fitness, Shade Structures, Pavilions, Wayfinding/Signage, Special Events
ade Structures,	<b>Recreation Center at Towne Lake</b> Lighting in Parks, Wayfinding / Signage
ecial Events,	<b>Robinson Ridge</b> Trails, Lighting in Parks, Outdoor Fitness, Shade Structures, Pavilions, Wayfinding/Signage
RW	<b>Rowlett Creek</b> Lighting in Parks, Outdoor Fitness, Shade Structures, Pavilions, Wayfinding / Signage
on, Outdoor Fitness, <b>SR</b> ng / Signage	<b>Senior Recreation Center</b> Adult / Senior Center, Outdoor Fitness, Wayfinding / Signage
ecial Events, Pavilions,	<b>Serenity</b> Lighting in Parks, Outdoor Fitness, Pavilions, Wayfinding / Signage
ial <b>TA</b>	<b>Tom Allen, Jr.</b> Lighting in Parks, Outdoor Fitness, Wayfinding / Signage
ess, Shade Structures,	<b>Towne Lake</b> Trails, Lighting in Parks, Restroom / Concession, Outdoor Fitness, Special Events, Pavilions, Wayfinding / Signage, Nature Preserve
ecial Events,	<b>Valley Creek</b> Trails, Lighting in Parks, Pavilions, Wayfinding / Signage
e <b>WB</b>	<b>W. B. Finney</b> Trails, Lighting in Parks, Shade Structures, Pavilions , Wayfinding / Signage
<b>y Park</b> ti-Use Fields, Lighting loor Fitness, Shade	<b>Wattley</b> Trails, Lighting in Parks, Shade Structures, Pavilions, Wayfinding / Signage, Practice Fields
Vayfinding / Signage,	<b>Winniford</b> Shade Structures, Pavilions, Wayfinding / Signage
VM	Veterans Memorial Upgraded Lighting in Parks
ayfinding / Signage	



## THE FUTURE OF McKINNEY

## GOALS & OBJECTIVES: Direction for Strategic & Economic Growth


- Establish regional and infrastructure incentives to increase becoming growth
- Develop a retail development strategy for key areas of the community to further diversify revenue sources and expand entertainment, dining, and shopping options
- Provide a strong city economy by facilitation a balance between industrial, commercial, residential, and open space.


## **Operational Excellence**

- · Establish a timeline for a Municipal Facility/ Downtown Parking
- Implement, performance, management practices that include developing and training staff and Board and Commission members
- Balance available resources to accommodate the growth and maintenance needs of the city
- Identify opportunities for internal efficiencies through recurring analyses and continuous improvement

### Maximize the Development Potential of the McKinney National Airport

- Implement initiatives and strategies to attract and expand corporate and commercial aviation
- Identify and implement land use regulations and policies which preserve and expand long-term operational success;
- Improve communication and marketing the value of the McKinney National Airport to the City and Region
- Continually maintain national recognition for excellence in Fixed Base Operations





### **Financially Sound Government**

- Provide funding and organizational frameworks to ensure continual economic improvements
- Balance resources generated by property taxes, sales taxas, and fees
- Pursue and maintain an AAA Bond Rating with S&P and Moody's
- Create financial plans for future growth as well as future maintenance

## Enhance the Quality of Life in McKinney

- Create affordable and accessible cultural arts activities and quality of life resources for all ages throughout the City
- Maximize public/private partnerships
- Develop Parks strategy to preserve green space for future park land
- Continue to market and highlight Downtown McKinney as a unique destination for residents and visitors alike

## Safe & Secure Community

- Maintain performance measures that set McKinney apart from other cities
- Pursue and maintain the highest Insurance Service Office (ISO) fire protection classification
- Pursue and maintain low crime rates in comparison to other communities
- Continually increase operational efficiency in public safety departments

## WORKING PARK MASTER PLAN PROJECTS

The following graphics represent parks master planning projects that will be used to develop and/or update parks in the McKinney system. Ongoing parks development projects can be found on the parks & recreation website.



#### MASTER PLAN FALCON CREEK



100

FALCON CREEK PARK

12





MCKINNEY

#### AL RUSCHHAUPT PARK

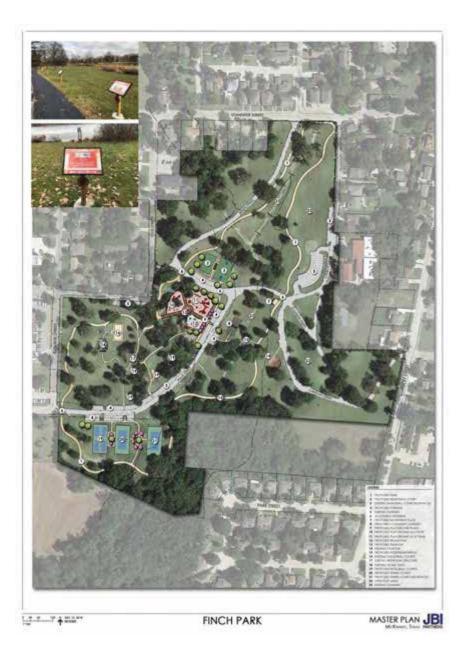
#### Kimley **»Horn**

#### Final Master Plan

#### Key Features:

- Expanded Playground w/ Security Lighting
- Pavilion & Shaded Picnic Grove
- Bench Swings
- Basketball Court
- Fitness Stations along Trail
- Open Play
- Park Edge Fencing
- Accessible Parking
- Trail w/ Bollard Lighting





MASTER PLAN W.B. FINNEY





0 30 60	D	,			
nicen		MCKINNEY PARKS DISCOVERY SLAMARY JUNIT 200	E. A. RANDLES PARK	10-C	34



Legend: (1) Seating Area (2) Pavilion 3 Baseball Field (4) Basketball Court 5 Pickleball Court 6 Nature Trail Open Lawn / Soccer Practice 8 Bridge Bridge
 Playground
 Splash Pad
 Restrooms Parking
 Pavilion & Restrooms 45

inter Cream

MASTER PLAN E.A. RANDLES

SUPPORT

MCKINNEY PARKS



KATHERINE B. WINNIFORD PARK

Legend: (1) Bridge (2) Seating Area 3 Parking A Neighborho Connection (5) Gathering Space 6 Expanded Playgrour (7) Existing Playground B Pavilion (9) Basketball Court () Boardwalk () Pond



NORTH 0 50 100 SCALE 1" = 100-0 MASTER PLAN MCKINNEY SOCCER COMPLEX DCBA DOM ( LANDONM AND PRIME Test Assessed ) Return from Assessed ) Return from Assessed CP1 OF NUMBER OF STAT 1001144

MASTER PLAN KATHERINE B. WINNIFORD

#### Final Master Plan

#### **Key Features:**

- New Playground w/ Rubberized Surfacing
- Running Track & Trail Loop
- Upgraded Basketball Court
- Skate Spot
- Picnic Grove
- Outdoor Classroom
- Upgraded Ballfields
- Upgraded Bleachers w/ Shade
- Open Sports Play





#### Final Master Plan

#### **Key Features:**

- Upgraded Ballfields
- Shaded Restroom & Concession w/ Picnic Seating
- Playground
- Skate Spot
- Reconfigured Parking
- Aquatic Center Drop Off
- Lighted Trail Loop
- Park Monument Signs





#### Final Master Plan

#### **Key Features:**

- Expanded Playground w/ Fibar Surfacing
- New Pavilion w/ Porch
- Upgraded Basketball Court
- Upgraded Pavilion w/ Shaded DG Picnicking Area
- Lighted Trail Loop
- Open Play
- Decorative Fence
- Reconfigured Parking

