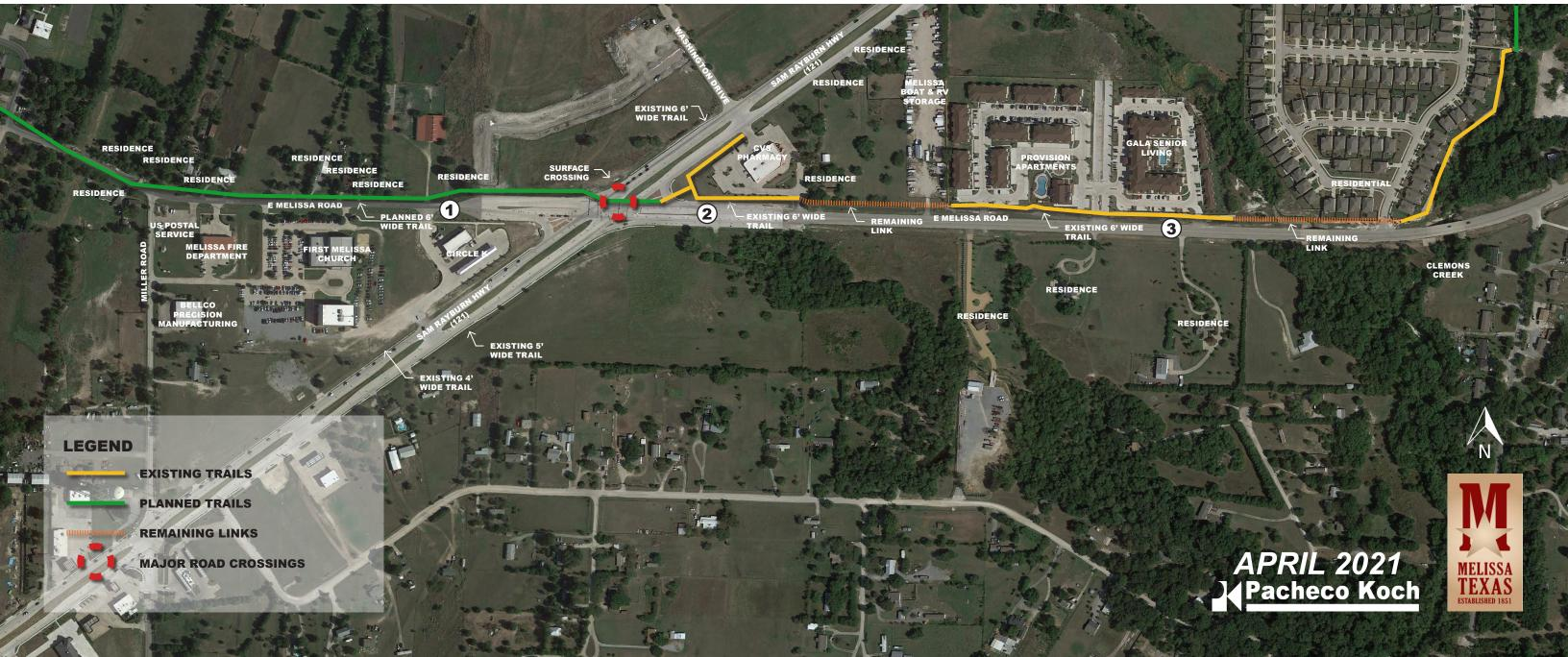


## TRAILS ENLARGEMENT PLAN A














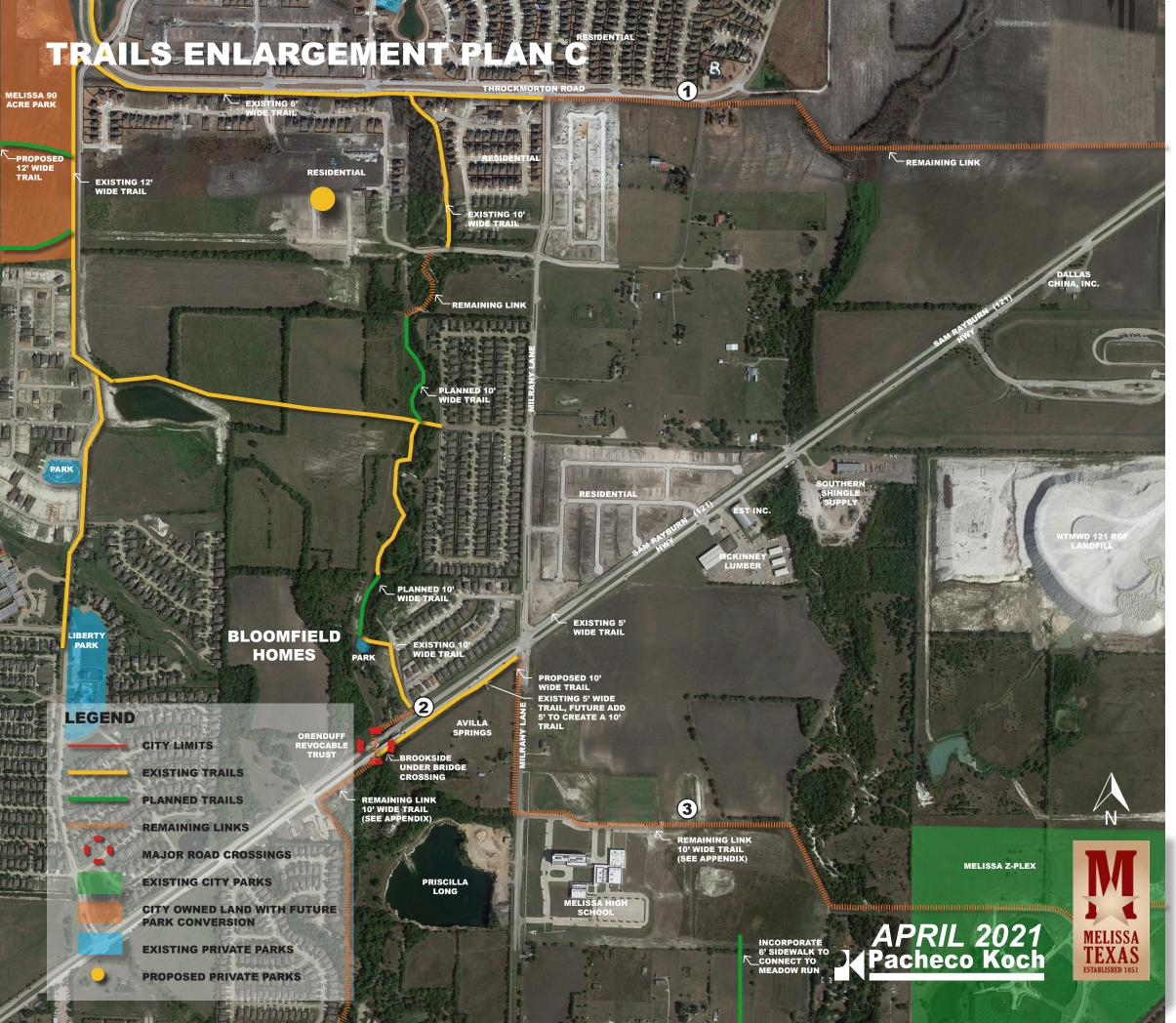
HWY 5 AT CITY HALL LOOKING NORTH



DART RAIL ADJACENT LOOKING NORTH



HWY 5 SURFACE CROSSING AT PENNSYLVANIA AVE





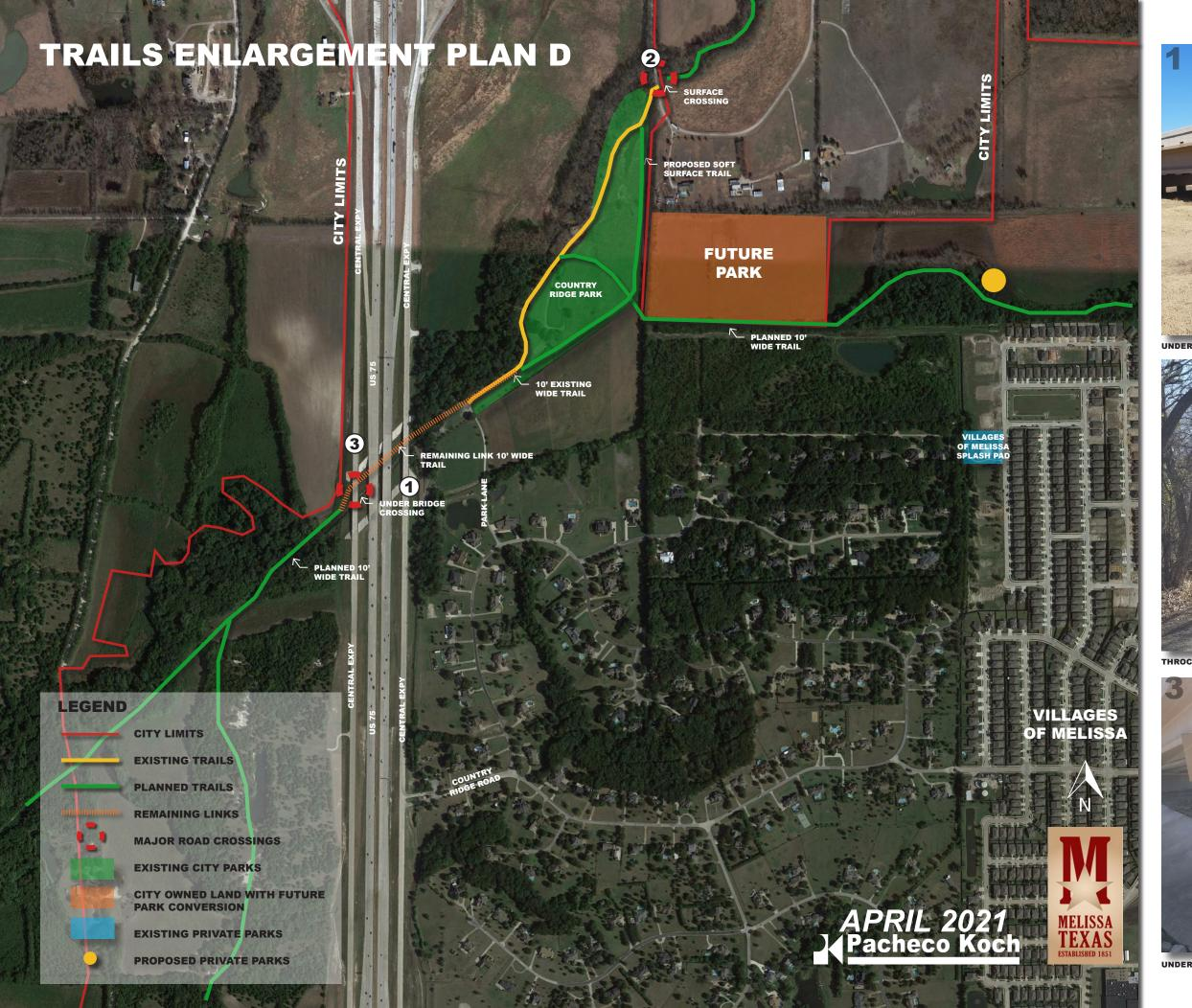
THROCKMORTON ROAD LOOKING EAST



121 SAM RAYBURN HWY OVERPASS LOOKING SOUTHEAST



PROPOSED TRAIL FROM MELISSA HIGH SCHOOL TO THE Z-PLEX LOOKING EAST





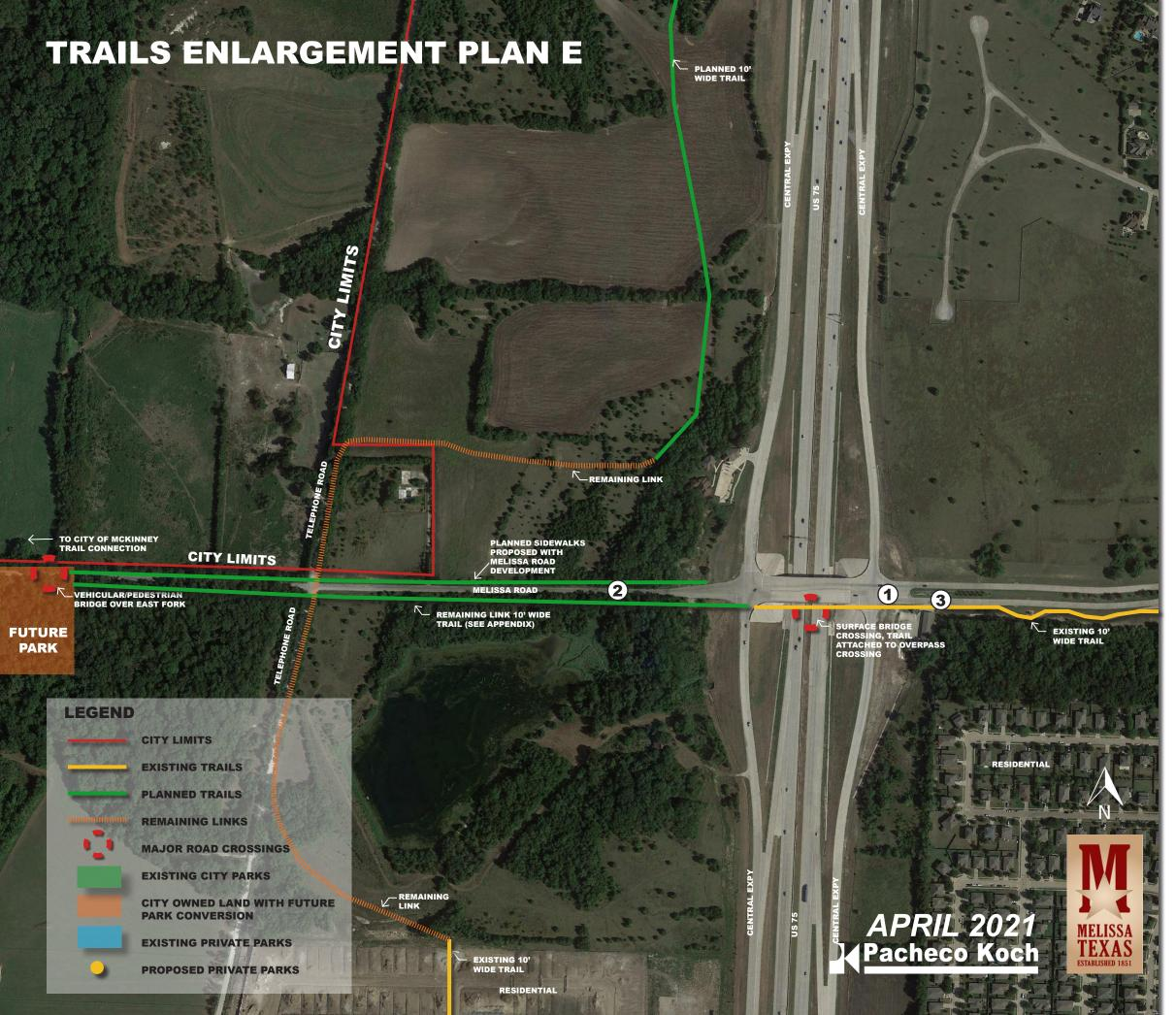
UNDER HWY 75 BRIDGE CROSSING LOCATION LOOKING EAS



THROCKMORTON CROSSING LOCATION LOOKING SOUT



**UNDER HWY 75 BRIDGE CROSSING LOCATION LOOKING WEST** 





**HWY 75 BRIDGE CROSSING LOCATION LOOKING WEST** 



MELISSA ROAD LOOKING WEST



MELISSA ROAD LOOKING EAST